An archaeological evaluation on Colchester Royal Grammar School playing fields (off Athelstan Road), Colchester, Essex

February 2002



on behalf of Tim Snow Architects

CAT project code: 02/2d Museum accession code: 2002.43 NGR: TL 9826 2438



Colchester Archaeological Trust 12 Lexden Road, Colchester, Essex CO3 3NF

tel.: (01206) 541051 tel/fax: (01206) 500124

email: archaeologists@colchester-arch-trust.co.uk

CAT Report 180 March 2002

Contents

1	Summary	1
2	Introduction	1
3	Archaeological background	1
4	Aim	1
5	The evaluation trench	1
6	Finds	2
7	Discussion and interpretation	2
8	Acknowledgements	2
9	Reference	2
	Glossary	2
	Archive deposition	2
12	Site data	2

Figures after p 3

EHCR summary sheet

List of plates and figures

Fig 1 Site location.
Fig 2 Trench location.
Fig 3 Trench section.
Fig 4 Trench plan.

Front cover: the evaluation trench, view south.

1 Summary

A single evaluation trench was excavated across the footprint of a new sports-block building on the Colchester Royal Grammar School playing fields. The object of the evaluation was to establish the nature and condition of any archaeological remains that were present on the site, and to assess how they would be affected by the construction of the new sports block. The trench was excavated to the natural subsoil, but no archaeological remains or features were exposed.

2 Introduction

- 2.1 This is an archive report on an archaeological evaluation by trial-trenching at the Colchester Royal Grammar School playing fields (off Athelstan Road), Colchester, Essex. The evaluation trench was located at NGR TL 9826 2438 (Fig 1).
- 2.2 The evaluation trench was excavated in front of the existing groundsman's building by the Colchester Archaeological Trust (CAT) on 13th of February 2002 (Fig 2).
- **2.3** All fieldwork was done in accordance with a specification agreed with the Archaeology Officer of Colchester Borough Council.
- **2.4** This report mirrors standards and practices contained in Colchester Borough Council's *Guidelines for the standards and practice of archaeological fieldwork in the Borough of Colchester* (1999).

3 Archaeological background

The development site is situated outside the historic Roman town wall and would have been on the periphery of the western cemetery area of the Roman town. There have been previous archaeological discoveries in the immediate area. The principal archaeological site consists of a substantial Roman temple complex which was partly excavated in 1947 (Essex Heritage Conservation Record or EHCR 13128). During the excavations at the temple complex, the natural gravel was found to be present at a level no deeper than 1m. Records of the work carried out on the temple complex site can be found in *Roman Colchester* (Hull 1958).

4 Aim

The aim of the evaluation was to establish the nature and condition of any archaeological remains that survive in the area which is to be affected by the construction of the new sports-block building on the site.

5 The evaluation trench

A single evaluation trench was dug, located 4.70m north of the west end of the existing groundsman's building. The trench measured $4m \times 1.80m$ and was cut by a mechanical excavator using a toothless ditching bucket. The trench was excavated to the natural subsoil at a depth of 60cm. The sides and the bottom of the trench were cleaned by hand. There were three contexts in the trench (Fig 3):

Layer or L1 - turf; this extended to a depth of 10cm, where it interfaced with the topsoil L2.

 L^2 – a yellow/brown sandy soil with frequent small stones and peg-tile flecks; L^2 continued to a depth of 50cm where the topsoil interfaced with the natural subsoil L^3 . L^3 – an orange/brown sandy gravel; the first 10cm of this was removed as the trench was excavated (to expose clean natural).

No archaeological remains or features were exposed in the trench after the initial excavation or after the trench was cleaned by hand (Fig 4).

6 Finds

No finds were recovered from the evaluation trench.

7 Discussion and interpretation

No archaeological features or finds were revealed by this evaluation.

8 Acknowledgments

The project was managed by Howard Brooks and the site work was carried out by Ben Holloway and Nigel Rayner. The project was monitored by Martin Winter, Archaeology Officer for Colchester Borough Council.

The Trust would like to thank Mr Peter Stebbings, Bursar of Colchester Royal Grammar School, for his assistance and for providing access to the site, and to Tim Snow Architects for commissioning the work.

9 Reference

Hull, M R, 1958 Roman Colchester, Society of Antiquaries Research Committee

Report, XX

10 Glossary

context specific location on an archaeological site, especially one where finds are

made

SMR Sites & Monuments Record

feature an identifiable thing like a pit, a wall, a drain, a floor; can contain

'contexts'

NGR National Grid Reference

natural geological deposit undisturbed by human activity

Roman the period from AD 43 to around AD 430

11 Archive deposition

The paper archive is held at Colchester Archaeological Trust, 12 Lexden Road, Colchester, Essex CO3 3NF, but it will be permanently deposited at Colchester Museum, under accession code 2002.43.

12 Site data

12.1 Site context list

Trench	Context	Description	Context date	
T1	L1	Turf	Modern	
T1	L2	Topsoil	Modern	
T1	L3	Natural	Glacial/post-glacial	

12.2 Soil descriptions

Trench	Context	Description
T1	L1	Turf, grey brown sandy loam contains occasional small
		stones.
T1	L2	Dark yellowish brown sandy loam, contains common small
		stones and occasional traces of peg-tile flecks.
T1	L3	Orange brown silty clay natural.

Ben Holloway, March 2002

© Colchester Archaeological Trust 2002

Distribution list:

Tim Snow Architects
Peter Stebbings, Colchester Royal Grammar School
Martin Winter, Archaeology Officer for Colchester Borough Council
Essex Heritage Conservation Record, Essex County Council



Colchester Archaeological Trust 12 Lexden Road,

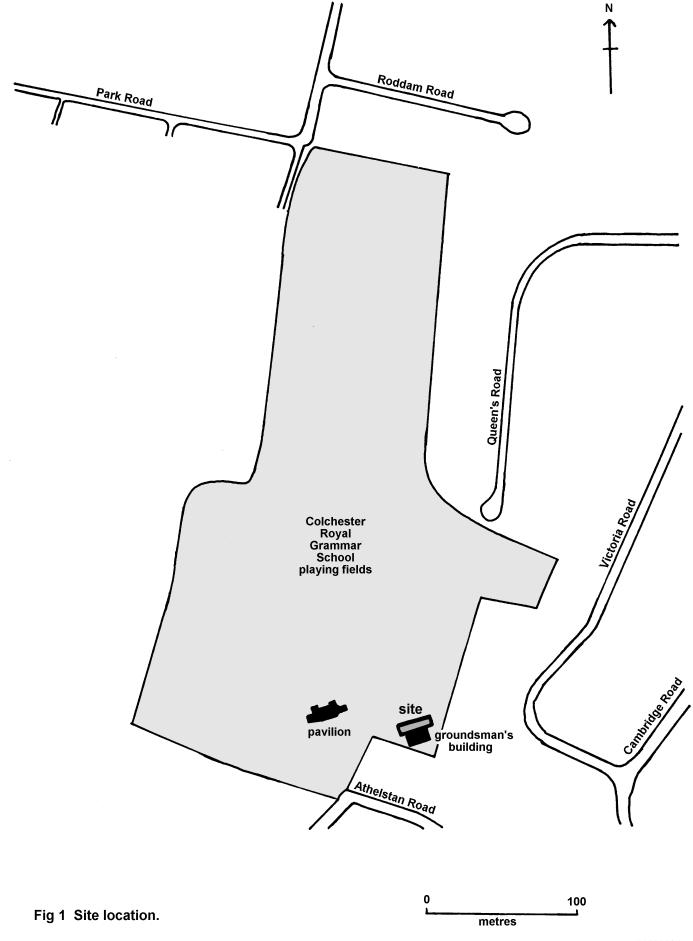
Colchester, Essex CO3 3NF

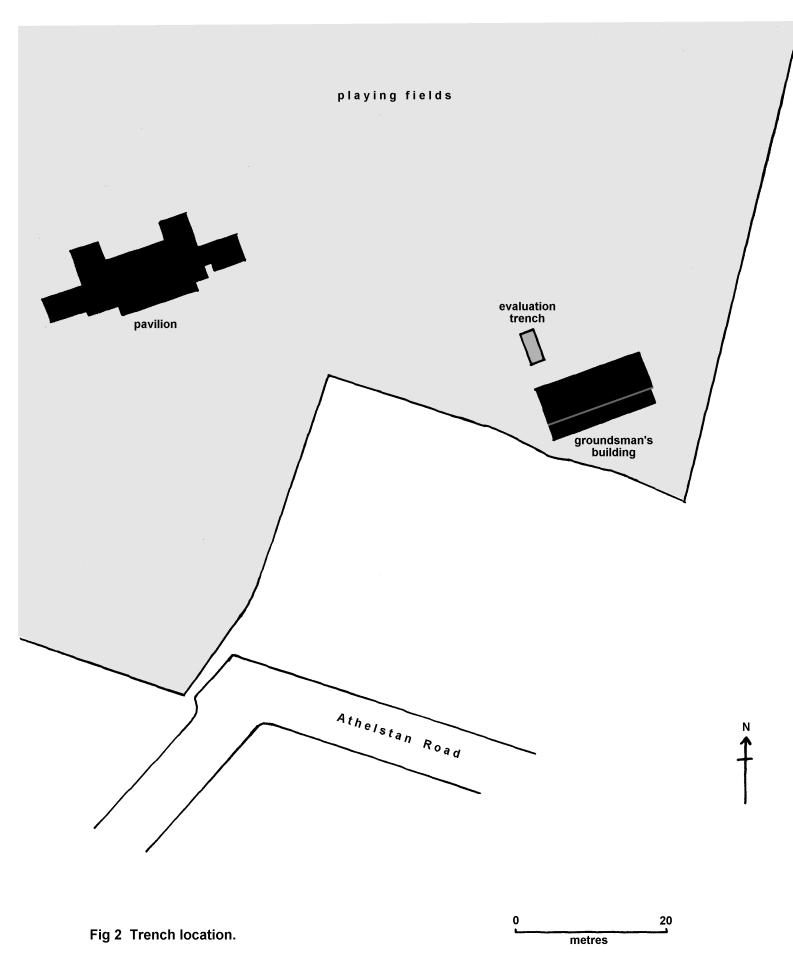
tel.: (01206) 541051 tel/fax: (01206) 500124

email: archaeologists@colchester-arch-trust.co.uk

Checked by: Howard Brooks Date: 15.03.02

athlon/c:/reports02/crgsfield02/rep180.doc





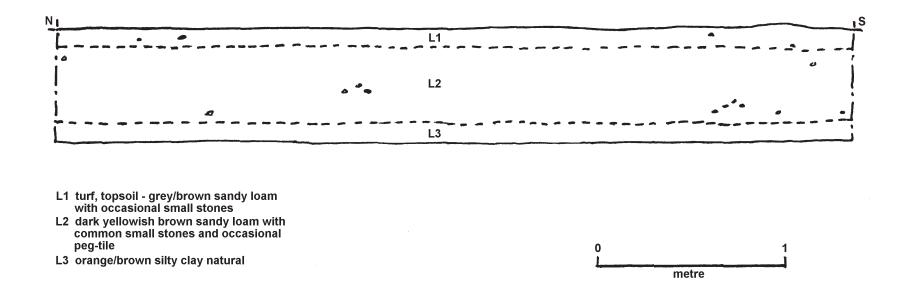


Fig 3 Trench section.

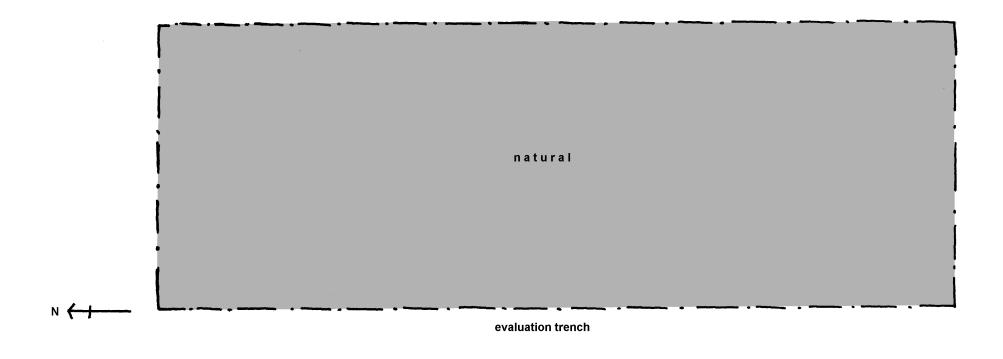


Fig 4 Trench plan; scale 1:20.



Essex Heritage Conservation Record/ Essex Archaeology and History

Summary sheet

Site address: Colchester Royal Grammar School playing fields (off Athelstan Road), Colchester, Essex				
Parish: Colchester	District: Colchester			
NGR: TL 9826 2438	Site code:			
	Museum accession code 2002.43			
Type of work: Evaluation	Site director/group:			
	Colchester Archaeological Trust			
Date of Work: February 2002	Size of area investigated:			
	1 small trench			
Location of finds/curating museum:	Funding source: Developer			
Colchester Museums	_			
Further seasons anticipated? No	Related SMR nos: 13128			
TI I GATED 100 1				

Final report: CAT Report 180 and summary in EAH

Periods represented: None

Summary of fieldwork results:

A single evaluation trench was excavated across the footprint of a new sportsblock building on the Colchester Royal Grammar School playing fields. The object of the evaluation was to establish the nature and condition of any archaeological remains that were present on the site, and to assess how they would be affected by the construction of the new sports block. The trench was excavated to the natural subsoil, but no archaeological remains or features were exposed.

Previous summaries/reports:	None	
Author of summary:		Date of summary:
Ben Holloway		6th March 2002