An archaeological evaluation at the site of the East Clacton reservoir and pumping station, Pork Lane, Great Holland, Essex November 2006

report prepared by Howard Brooks and Ben Holloway

on behalf of Tendring Hundred Water Services Ltd

NGR: TM 202 203 (c) CAT project ref.: 06/11f

Colchester Museums accession code: 2006.134



Colchester Archaeological Trust 12 Lexden Road, Colchester, Essex CO3 3NF

tel.: (01206) 541051 (01206) 500124

email: archaeologists@catuk.org

CAT Report 402 January 2007

Contents

1	Summary	1
2	Introduction	1
3	Archaeological background	1
4	Aims	1
5	Results	1
6	Finds	2
7	Conclusions	2
8	Archive deposition	3
9	Acknowledgements	3
10	References	3
11	Glossary	3

after p 4 **Figures**

EHER summary sheet

- **List of figures**Fig 1 Site location, showing cropmarks.
- Fig 2 Location of trenches T1-T7, showing alignment of ditches F3/F10 and F4/F8.
- Fig 3 T1-T7: trench plans.
- Fig 4 T1-T5: trench and feature sections.

1 Summary

An evaluation by seven trial-trenches revealed four ditches, two pits and four natural features. Although the features are undated, the fills and alignment of the ditches suggest a post-medieval or modern origin. One of the pits may be of a similar date.

2 Introduction (Fig 1)

- **2.1** This is the report on an archaeological evaluation on the proposed site of a reservoir and pumping station at Pork Lane, Great Holland, Essex.
- 2.2 The evaluation was commissioned by Tendring Hundred Water Services Ltd, and was undertaken by the Colchester Archaeological Trust (CAT) between November 21st and November 23rd 2006. Post-excavation work took place between 23rd November 2006 and 10th January 2007.
- 2.3 The 2.9 hectare site is centred at NGR TM 202 203. It lies 1.5km to the north of Great Holland, and 0.2km to the south of Birch Hoe Farm (Fig 1).
- **2.4** The site is currently under cultivation.
- 2.5 Descriptions of the excavation and recording methods used may be found in the Written Scheme of Investigation (WSI) for the site produced by CAT in September 2006.
- 2.6 This report follows the standards set out in Colchester Borough Council's Guidelines on standards and practices for archaeological fieldwork in the Borough of Colchester (CM 2002) and Guidelines on the preparation and transfer of archaeological archives to Colchester Museums (CM 2003), and the Institute of Field Archaeologists' Standard and guidance for archaeological field evaluation (IFA 1999) and Standard and guidance for the collection, documentation, conservation and research of archaeological materials (IFA 2001). The guidance contained in the documents Management of archaeological projects (MAP 2), and Research and archaeology: a framework for the Eastern Counties 1. Resource assessment (EAA 3), Research and archaeology: a framework for the Eastern Counties 2. Research agenda and strategy (EAA 8), and Standards for field archaeology in the East of England (EAA 14) was also followed.

3 Archaeological background

There is little available information regarding archaeological activity on the evaluation site itself. However, the site lies within an area of cropmarks (Fig 2), with a concentration to the west of the site and south of Birch Hoe Farm (Essex Historic Environment Record or EHER no 3570). These cropmarks include field boundaries and a possible trackway. They are undated, although the likelihood is that they are of prehistoric or Romano-British date. There are no cropmarks on the evaluation site.

4 Aim

The aim of the evaluation was to establish and record the depth, extent, date, significance and condition of the archaeological remains surviving on the site. This information could then inform an assessment of the likely impact of the proposed development on the archaeological remains.

5 Results (Figs 1-4)

The seven, 1.8m-wide x 30m-long evaluation trenches (Trenches or T1-T7) were excavated using a 360° mechanical excavator with a toothless ditching bucket down to the first archaeological layers, after which all features were investigated by hand.

All trenches were excavated through topsoil (L1, 150-200mm in depth), and a lower soil layer (L2, up to 50mm in depth). L2 sealed natural geological sands and gravels (L3) and all the archaeological features.

Trench 1

Two features were found in T1, linear feature F1 and pit F2. Neither contained datable material, and their leached-out fills suggest that they are natural in origin.

Trench 2

Three features were found in T2, none of which produced any datable material. These were two linear features (F3, F4) and a small pit (F5). Both of the linear features were intercepted by other trenches, ie F4 in T4 as F8 and F3 in T5 as F10.

The fills of both linear features were humic and contained organic material. Their shape and profile suggest that they are possibly post-medieval or modern field boundary ditches. The leached-out fill and irregular profile of pit F5 suggest that it is natural in origin.

Trench 3

Two features were found in T3, linear feature F6 and pit F9. The linear feature was very shallow, with a leached-out stony fill indicating a natural origin. The pit produced no datable material, although the fill was humic and there was a slight charcoal concentration on the eastern edge. This may indicate a post-medieval or modern origin.

Trench 4

Two features were found in T4. One was linear feature F8, which is a continuation of ditch F4 in T2, and probably forms part of a post-medieval or modern field boundary. The second linear feature (F7) appeared to be of natural origin. Its shallow profile and leached-out fill suggest that it is a glacial channel.

Trench 5

A single feature was found in T5, a ditch (F10) which appeared to be a continuation of F3 in T3. The fill of F10 contained no datable material, although there was a slight charcoal concentration in its upper fill. It was probably part of a field boundary.

Trench 6

No archaeological features were found in T6.

Trench 7

No archaeological features were found in T7.

6 Finds

There were no finds.

7 Conclusions

There is an area of cropmarks in the field to the west of the evaluation site. They are unexcavated, and the EHER lists them as undated (EHER no 3570). However, there would be a general presumption that field boundaries and trackways of this type are prehistoric or Romano-British in date.

The features excavated in the 2006 evaluation are also undated. However, two of the ditches are aligned approximately north-west to south-east, parallel to Pork Lane. They also both had slightly humic fills, suggesting a recent origin. On that basis, it is reasonable to suggest that ditches F3/F10 and F4/F8 are contemporary with the current landscape of roads and field boundaries, which is probably of medieval or post-medieval origin.

8 Archive deposition

The evaluation archive, including the site records, photographs and finds, will be permanently deposited with Colchester Museums under accession code COLEM 2006.134.

9 Acknowledgements

CAT is grateful to Tendring Hundred Water Services Ltd for commissioning and funding the evaluation. The project was monitored by Mr Pat Connell of Essex County Council Historic Environment Management team officer. The site work was directed by B Holloway and carried out by W Clarke, L Driver and C Lister.

Cuidalinas an atanalanda and muantinas for avalance lanias.

10 References

СМ	2002	Guidelines on standards and practices for archaeological
		fieldwork in the Borough of Colchester
CM	2003	Guidelines on the preparation and transfer of archaeological
		archives to Colchester Museums
EAA 3	1997	Research and archaeology: a framework for the Eastern
		Counties 1. Resource assessment, East Anglian
		Archaeology, Occasional Papers, 3, ed by J Glazebrook
EAA 8	2000	Research and archaeology: a framework for the Eastern
		Counties 2. Research agenda and strategy, East Anglian
		Archaeology, Occasional Papers, 8, ed by N Brown & J
		Glazebrook
EAA 14	2003	Standards for field archaeology in the East of England, East
		Anglian Archaeology, Occasional Papers, 14, ed by D
		Gurney
IFA	1999	Standard and guidance for archaeological field evaluation
IFA	2001	Standard and guidance for the collection, documentation,
		conservation and research of archaeological materials
MAP 2	1991	Management of archaeological projects, 2nd edition
		(English Heritage)
WSI	2006	Written scheme of investigation for an archaeological
		evaluation at the East Clacton reservoir and pumping
		station, Pork Lane, Great Holland, Essex

11 Glossary

AUD	above Ordnance Survey datum point based on mean sea level at

Newlyn, Cornwall

CBCAO Colchester Borough Council Archaeology Officer

CM Colchester Museums ECC Essex County Council

feature an identifiable thing like a pit, a wall, a drain, a floor

IFA Institute of Field Archaeologists medieval period from AD 1066 to *c* AD 1500

modern period from c 1850 onwards to the present

NGR National Grid Reference

natural geological deposit undisturbed by human activity

post-medieval period from c 1500 to c 1850

Roman the period from AD 43 to AD 410 approximately

WSI written scheme of investigation

© Colchester Archaeological Trust 2007

Distribution list:

Tendring Hundred Water Services Ltd (Mr Martin Henderson)
Pat Connell, ECC Historic Environment Management team, Essex County Council



Colchester Archaeological Trust

12 Lexden Road, Colchester, Essex CO3 3NF

tel.: (01206) 541051

(01206) 500124

email: archaeologists@catuk.org

checked by: Philip Crummy date: Philip Crummy

Adams c:/reports07/clacton/east clacton/report402.doc

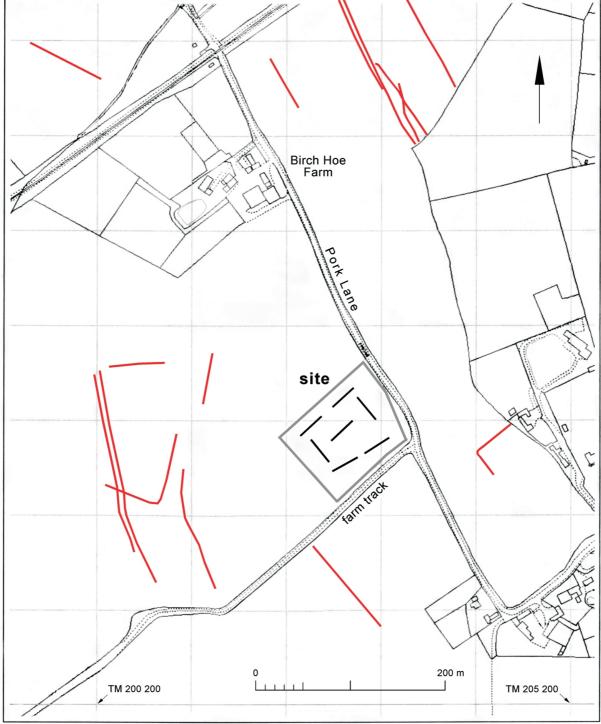


Fig 1 Site location, showing cropmarks (in red).

© Crown copyright. All rights reserved. Licence number 100039294.

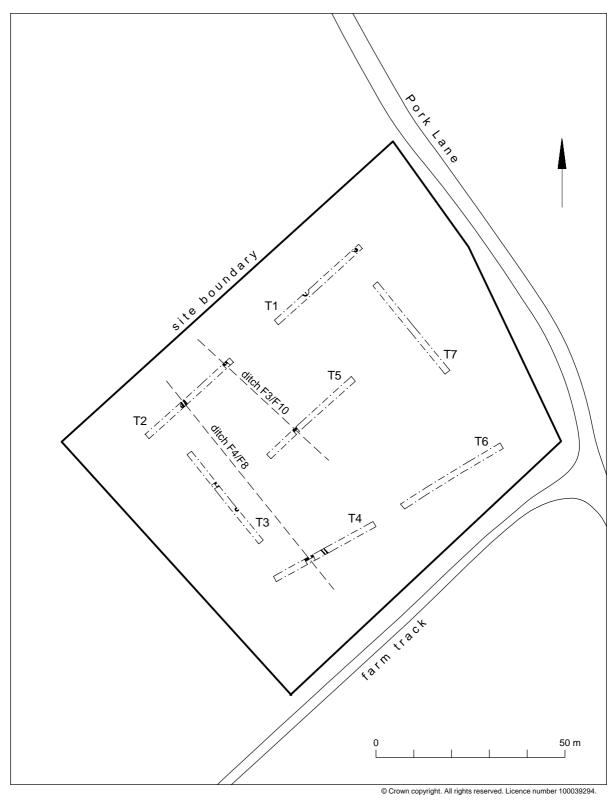


Fig 2 Location of trenches (T1-T7), showing alignment of ditches F3/F10 and F4/F8.

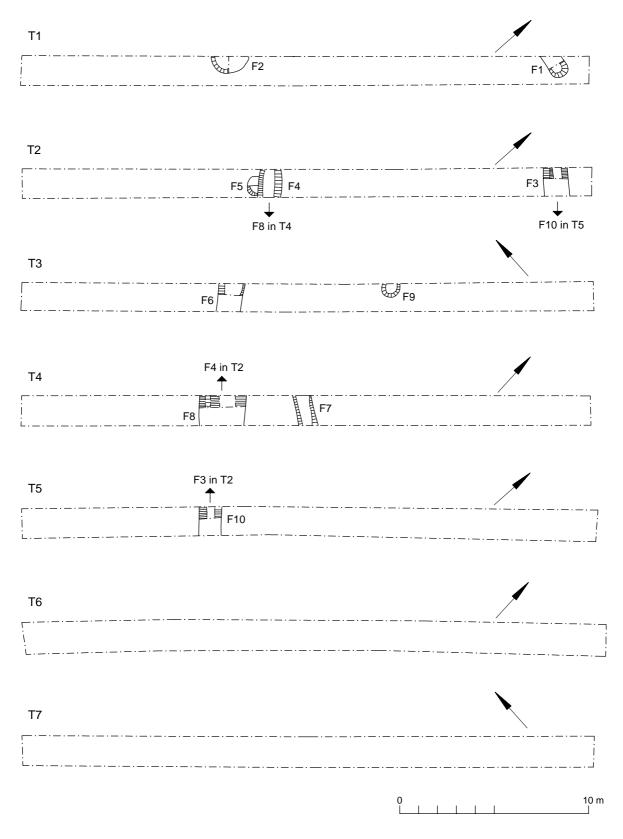


Fig 3 T1-T7: trench plans.

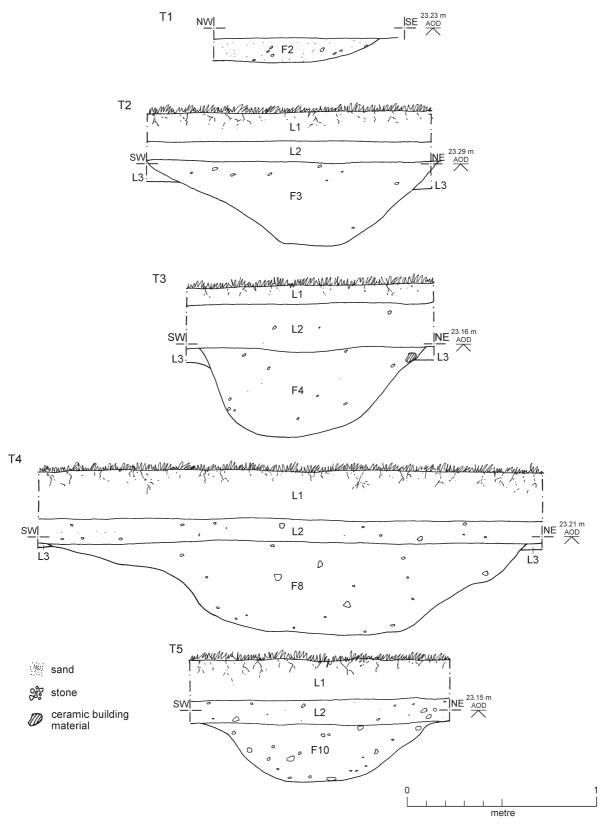


Fig 4 T1-T5: trench and feature sections.

Essex Historic Environment Record/ Essex Archaeology and History

Summary sheet

Site address: the site of the East Clacton reservoir and pumping station, Pork Lane, Great Holland, Essex				
Parish: Great Holland	District: Tendring			
NGR: TM 202 203 (centre)	Site code: Museum accession code: 2006.134			
Type of work: Evaluation	Site director/group: Colchester Archaeological Trust			
Date of work: November 2006	Size of area investigated: seven trenches in a 2.9 hectare site			
Location of finds/curating museum: Colchester Museums	Funding source: Developer			
Further seasons anticipated? Not known	Related EHER nos: 3570			
Final report: CAT Report 402 and summary in EAH				
Periods represented: None				
Summary of fieldwork results: An evaluation by seven trial-trenches revealed four ditches, two pits and four natural features. Although the features are undated, the fills and alignment of the ditches suggest a post-medieval or modern origin. One of the pits may be of a similar date.				
Previous summaries/reports: None				
Author of summary: H Brooks and B Holloway	Date of summary: January 2007			