# Archaeological monitoring and recording at the Mercury Theatre, Balkerne Gate, Colchester, Essex, CO1 1PT

## December 2016



## by Laura Pooley

figures by Howard Brooks (with additions by Laura Pooley) and Emma Holloway

fieldwork by Nigel Rayner

# commission by Lee Spalding on behalf of Colchester Borough Council

NGR: TL 99281 25157 (centre)
Planning reference: n/a
CAT project ref.: 16/12e

Colchester Museum accession code COLEM: 2016.122

CHER ref: ECC3924

OASIS reference: colchest3-271366



#### **Colchester Archaeological Trust**

Roman Circus House, Roman Circus Walk, Colchester, Essex, CO2 7GZ

*tel.:* 01206 501785 *email:* lp@catuk.org

CAT Report 1048 January 2017

#### **Contents**

1	Summary	1
2	Introduction	1
3	Archaeological background	1
4	Results	2
5	Finds	2
6	Discussion	2
7	Acknowledgements	2
8	References	3
9	Abbreviations and glossary	3
10	Contents of archive	3
11	Archive deposition	4

Figures after p4

EHER summary sheet

Appendix 1 OASIS Summary

## List of figures

Cover: general site shot

- Fig 1 Proposed new buildings (blue tone) and landscaping (brown tone) with boreholes shown. Shown in relation to the 1965-7, 1996 and 1997 archaeological work on and around the theatre site
- Fig 2 Borehole sections

#### 1 Summary

Archaeological monitoring and recording was carried out at the Mercury Theatre, Balkerne Gate, Colchester, Essex during the excavation of two boreholes as part of preliminary work for the Mercury Rising project. The theatre is known to be located on the site of one or more Roman town-houses with robbed-out walls, tessellated and mosaic floors. Roman layers were encountered at 1.4-2.8m below current ground level in borehole 1 and 1.2-3m bcgl in borehole 2.

#### 2 Introduction (Fig 1)

This report presents the results of archaeological monitoring and recording at the Mercury Theatre, Balkerne Gate, Colchester, Essex which was carried out between 12th-14th December 2016. The work was commissioned by Lee Spalding, on behalf of Colchester Borough Council, during the excavation of boreholes associated with the Mercury Rising development project, and was undertaken by Colchester Archaeological Trust (CAT).

In response to consultation with Colchester Borough Council Planning Services (CBCPS), the Colchester Borough Council Archaeological Advisor Jess Tipper advised that in order to establish the archaeological implications of this application, the applicant should be required to commission a scheme of archaeological investigation in accordance with paragraphs 128, 129 and 132 of the *National Planning Policy Framework* (DCLG 2012).

All archaeological work was carried out in accordance with a *Brief for Continuous Archaeological Recording*, detailing the required archaeological work, written by Jess Tipper (CBCPS 2015), and a written scheme of investigation (WSI) prepared by CAT in response to the brief and agreed with CBCPS (CAT 2015).

In addition to the brief and WSI, all fieldwork and reporting was done in accordance with English Heritage's *Management of Research Projects in the Historic Environment* (*MoRPHE*) (English Heritage 2006), and with *Standards for field archaeology in the East of England* (EAA **14** and **24**). This report mirrors standards and practices contained in the Institute for Archaeologists' *Standard and guidance for archaeological watching brief* (ClfA 2014a) and *Standard and guidance for the collection, documentation, conservation and research of archaeological materials* (ClfA 2014b).

#### 3 Archaeological background

The following archaeological background draws on the major published sources for Colchester archaeology (listed below), and also on the Colchester Historic Environment Record (CHER) and the Essex Historic Environment Record (EHER).

A preliminary archaeological desk-based assessment for the Mercury Theatre site was produced in August 2015 (CAT Report 858, by Howard Brooks). The following is a summary taken from that report.

Three major archaeological projects have taken place on the Mercury Theatre site.

#### The 1965-7 evaluations

In 1965, Colchester Archaeological Group dug ten trenches in what was then the grounds of St Mary's Rectory. They found the gravel foundation of a Roman metalled surface on the eastern side of insula 25a, a robbed-out Roman wall, and a tessellated pavement (i.e., a Roman floor made of small red ceramic cubes – effectively a plain mosaic floor) (Holbert 1966). The report describes significant remains (ie, Roman floors) between c 0.76m and 1.52m below ground level (bgl)). Two sections show floors at c 1.2m bgl).

The Group returned in 1967 and dug nine more trenches. These found significant lengths of Roman walling – undoubtedly more parts of the same Roman town house which came to light in 1965. They also trenched across the Roman rampart behind the Roman town wall. The results of this dig were published (Dunnett 1971) but unfortunately no depths or sections were recorded, although it seems unlikely that there is much variation from the depths recorded in 1965 (above).

#### The 1996 evaluation

In advance of major proposed changes at the Theatre (which were never carried out in full), Colchester Archaeological Trust was commissioned to evaluate the site by means of nine archaeological trenches. Mortar floors, robbed walls, a tessellated pavement and mosaic floor were among the Roman remains identified at a depth of 0.8-1m below ground level.

#### The 1997 mitigation

An archaeological mitigation was carried out by CAT in 1997 and all the stanchion holes of the new eastern extension were excavated. The excavations revealed more tessellated floors, robbed-out Roman walls, and the intact plinth of a fortress building (the 1st-century fortress underlies the late Roman town). Roman features were encountered between 1.2m-1.9m bgl.

Together these investigations show that the Mercury Theatre site contains the remains of one or more Roman town-houses with mosaic and tessellated floors surviving *in situ*. Earlier first-century military plinths associated with the 1st century fortress also appear to have survived. Any development around the Theatre could potentially have a significant impact of these archaeological remains.

#### 4 Results (Figs 1-2)

Two boreholes were excavated on the southwest corner of the theatre and to the east. The boreholes measured 0.3m diameter and were hand-dug to a depth of 1.2m and machine-excavated thereafter.

See Fig 2 for full description of layers.

Borehole 1: Roman layers were encountered at depths of 1.4-2.8m below current ground level with a possible demolition spread sealing possible Boudican layers.

Borehole 2: This borehole was not as clear, but Roman layers appear to have been encountered at depths of 1.2-3m below current ground level.

#### 5 Finds

No archaeological finds were retained but where seen are listed on Fig 2.

#### 6 Discussion

The two boreholes around the Mercury Theatre indicate that Roman layers will be encountered at depths of 1.2-3m below current ground level.

#### 7 Acknowledgements

CAT thanks Lee Spalding and Colchester Borough Council for commissioning and funding the work. The project was managed by C Lister and carried out by N Rayner. Figures were prepared by L Pooley and E Holloway. The project was monitored for CBCPS by Jess Tipper.

#### 8 References

Note: all CAT reports, except for DBAs, are available online in PDF format at <a href="http://cat.essex.ac.uk">http://cat.essex.ac.uk</a>

Brown, D	2007	Archaeological Archives: A guide to best practice in creation, compilation, transfer and curation
CAR 6	1992	Colchester Archaeological Report <b>6</b> : Excavations at Culver Street, the Gilberd School and other sites in Colchester, 1971- 85. by P Crummy
CAT	2014	Health & Safety Policy
ClfA	2014a	Standard and Guidance for an archaeological watching brief
ClfA	2014b	Standard and guidance for the collection, documentation, conservation and research of archaeological materials
Crummy, P	1997	City of victory, the story of Colchester, Britain's first Roman town
DCLG	2012	National Planning Policy Framework
Dunnett, Rosalind	1971	'St Mary's Rectory', pages 62-77, Transactions of the Essex Archaeological Society, Vol III (New Series), part 1.
English Heritage	2006	Management of Research Projects in the Historic Environment (MoRPHE)
Gurney, D	2003	Standards for field archaeology in the East of England. East Anglian Archaeology Occasional Papers 14 (EAA 14).
Holbert, P R	1966	'Preliminary report on the excavations in the garden of St Mary's Rectory, Colchester, 1965. <i>CAG Annual Bulletin</i> <b>9</b> (1966), 10-14.
Hull, M Medlycott, M	1963 2011	Victoria County History (VCH), Volume 3 Roman Essex Research and archaeology revisited: A revised framework for the East of England. East Anglian Archaeology Occasional Papers 24 (EAA <b>24</b> )

#### 9 Abbreviations and glossary

CAT Colchester Archaeological Trust

CBCPS Colchester Borough Council Planning Services

CBM brick/tile (ceramic building material)
CHER Colchester Historic Environment Record
ClfA Chartered Institute for Archaeologists

context specific location of finds on an archaeological site

feature (F) an identifiable thing like a pit, a wall, a drain: can contain 'contexts'

layer (L) distinct or distinguishable deposit of soil modern period from c AD 1800 to the present

natural geological deposit undisturbed by human activity

post-medieval from Henry VIII to c AD 1800
Roman the period from AD 43 to c AD 410
UAD Urban Archaeological Database
WSI Written Scheme of Investigation

#### 10 Contents of archive

Finds: n/a

Paper and digital record

One A4 document wallet containing:

The report (CAT Report 1048)

CBCPS Evaluation Brief, CAT Written Scheme of Investigation

Original site record (Feature and layer sheets, Finds record, plans)

Site digital photos and log, Architectural plans, Attendance register, Risk assessment

#### 11 Archive deposition

The paper and digital archive is currently held by the Colchester Archaeological Trust at Roman Circus House, Roman Circus Walk, Colchester, Essex, CO2 7GZ, but will be permanently deposited with Colchester Museum under accession code COLEM: 2016.122.

#### © Colchester Archaeological Trust 2017

#### **Distribution list**

Lee Spalding, Colchester Borough Council Jess Tipper, Colchester Borough Council Planning Services Essex Historic Environment Record



#### **Colchester Archaeological Trust**

Roman Circus House, Roman Circus Walk, Colchester, Essex, CO2 7GZ

tel.: 01206 501785 email: lp@catuk.org

Checked by: Philip Crummy Date: 22.12.2016

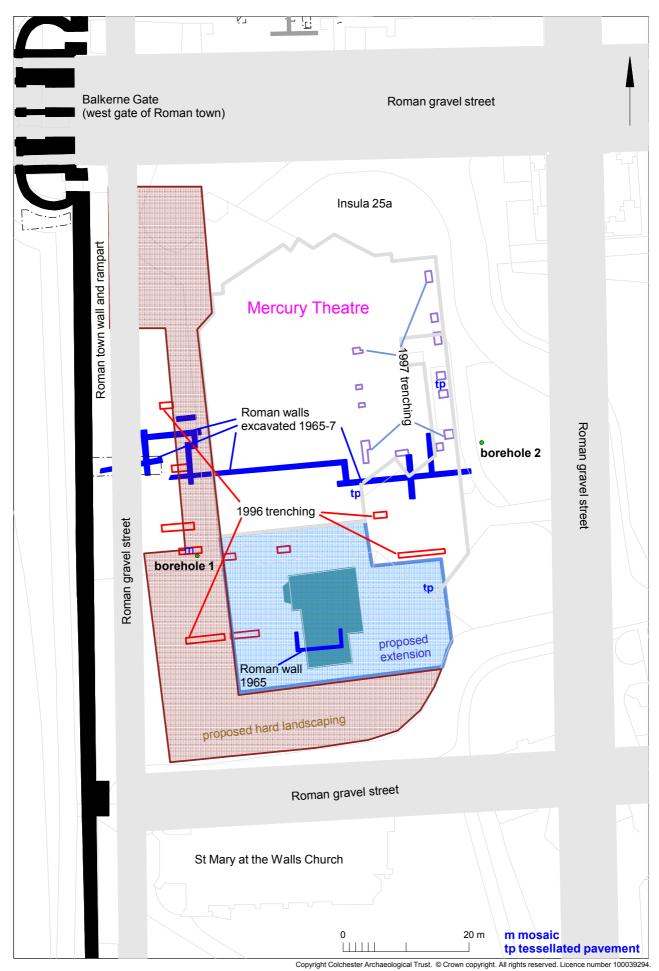


Figure 1 Proposed new building (blue tone) and landscaping (brown tone) with boreholes shown as Shown in relation to the 1965-7, 1996 and 1997 archaeological work on and around the theatre site

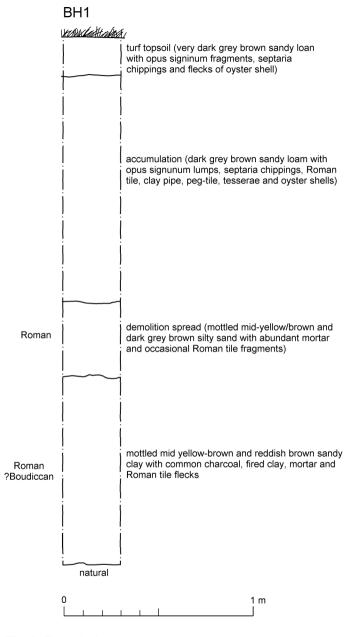
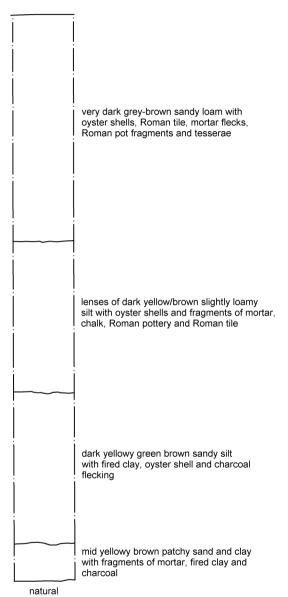


Fig 2 Bore-hole sections.





## Essex Historic Environment Record/ Essex Archaeology and History

#### **Summary sheet**

Address: Mercury Theatre, Balkerne Gate, Colchester, Essex,				
CO1 1PT				
Parish: Colchester	District: Colchester			
<b>NGR:</b> TL 99281 25157 (centre)	Site code:			
	CAT project ref.: 16/12e			
	CHER ref: ECC3924			
	OASIS ref: colchest3-271366			
Type of work:	Site director/group:			
Monitoring and recording	Colchester Archaeological Trust			
Date of work:	Size of area investigated:			
12th-14th December 2016	0.48ha			
Location of curating museum:	Funding source:			
Colchester museum	Colchester Borough Council			
accession code COLEM: 2016.122				
Further seasons anticipated?	Related CHER/EHER number:			
yes				

Final report: CAT Report 1048

Periods represented: Roman, Modern

#### Summary of fieldwork results:

Archaeological monitoring and recording was carried out at the Mercury Theatre, Balkerne Gate, Colchester, Essex during the excavation of two boreholes as part of preliminary work for the Mercury Rising project. The theatre is known to be located on the site of one or more Roman town-houses with robbed-out walls, tessellated and mosaic floors. Roman layers were encountered at 1.4-2.8m below current ground level in borehole 1 and 1.2-3m bcgl in borehole 2.

Previous summaries/reports: CAT Report 858

CBC monitor: Jess Tipper

Keywords: –	Significance: –
Author of summary: Laura Pooley	Date of summary: January 2017
Laura i ooloy	Dandary 2017

# **OASIS DATA COLLECTION FORM: England**

List of Projects | Manage Projects | Search Projects | New project | Change your details | HER coverage | Change country | Log out

#### **Printable version**

OASIS ID: colchest3-271366

#### **Project details**

Project name Archaeological monitoring and recording at Mercury Theatre, Balkerne Gate, Colchester,

Essex, CO1 1PT

Short description of the project

Archaeological monitoring and recording was carried out at the Mercury Theatre, Balkerne Gate, Colchester, Essex during the excavation of two boreholes as part of preliminary

work for the Mercury Rising project. The theatre is known to be located on the site of one or more Roman town-houses with robbed-out walls, tessellated and mosaic floors. Roman layers were encountered at 1.4-2.8m below current ground level in borehole 1 and 1.2-3m

bcgl in borehole 2.

Project dates Start: 12-12-2016 End: 14-12-2016

Previous/future

work

Yes / Not known

Any associated project reference

codes

16/12e - Contracting Unit No.

Any associated project reference

codes

ECC3924 - HER event no.

Any associated project reference

codes

COLEM: 2016,122 - Museum accession ID

Type of project Recording project

Site status None

Current Land use Community Service 2 - Leisure and recreational buildings

Monument type N/A None Significant Finds N/A None

Investigation type "Watching Brief" Prompt Planning condition

#### **Project location**

Country England

Site location ESSEX COLCHESTER COLCHESTER Mercury Theatre

Postcode CO1 1PT Study area 0.48 Hectares

Site coordinates TL 99281 25157 51.888765674 0.896239129735 51 53 19 N 000 53 46 E Point

#### **Project creators**

Name of Colchester Archaeological Trust Organisation

Project brief

none

originator

Project design originator

none

Project

Chris Lister

director/manager

Project supervisor Nigel Rayner

Type of

Borough Council

sponsor/funding

body

#### **Project archives**

Physical Archive

No

Exists?

Digital Archive

Colchester Museum

recipient

Digital Contents

"none"

Digital Media

"Images raster / digital photography"

available

Paper Archive

Colchester Museum

recipient

"none"

Paper Media available

**Paper Contents** 

"Miscellaneous Material", "Photograph", "Plan", "Report", "Section"

# Project bibliography 1

Grey literature (unpublished document/manuscript)

Publication type

Title Archaeological monitoring and recording at Mercury Theatre, Balkerne Gate, Colchester,

Essex, CO1 1PT: December 2016

Author(s)/Editor(s) Pooley, L.

Other

CAT Report 1048

bibliographic details

Date 2016

Issuer or publisher Colchester Archaeological Trust

Place of issue or publication

Colchester

Description

A4 ringbound loose leaf

URL .

http://cat.essex.ac.uk/all-reports.html

Entered by

Laura Pooley (Ip@catuk.org)

Entered on

22 December 2016

# **OASIS:**

Please e-mail Historic England for OASIS help and advice © ADS 1996-2012 Created by Jo Gilham and Jen Mitcham, email Last modified Wednesday 9 May 2012 Cite only: http://www.oasis.ac.uk/form/print.cfm?id=271965 for this page