Archaeological monitoring and recording at Castle Park (Sensory Garden), Colchester, Essex, CO1 1UG

November 2016 - January 2017



by Dr Elliott Hicks

figures by Sarah Carter fieldwork by Sarah Carter, Chris Lister and Adam Wightman

on behalf of Ian Baalham, Colchester Borough Council

NGR: TL 99965 25311 (centre) Planning reference: n/a CAT project ref.: 16/10e Colchester Museum accession code: COLEM: 2017.105 CHER ref: ECC 4026 OASIS reference: colchest3-290063



Colchester Archaeological Trust Roman Circus House, Roman Circus Walk, Colchester, Essex, CO2 7GZ

tel.: 01206 501785 email: <u>lp@catuk.org</u>

CAT Report 1132 July 2017

Contents

Summary	1
Introduction	1
Archaeological background	1
Results	2
Finds	3
Discussion	3
Acknowledgements	3
References	3
Abbreviations and glossary	3
Contents of archive	4
Archive deposition	4
	Introduction Archaeological background Results Finds Discussion Acknowledgements References Abbreviations and glossary Contents of archive

Figures

after p4

Appendix 1 OASIS Summary

List of photographs and figures

Cover: general site shot

Photograph 1 South end of back trench - looking east 2

- Fig 1Site locationFig 2ResultsFig 3Representative Section

1 Summary

Archaeological monitoring and recording was carried out at Castle Park, Colchester (a scheduled monument, NHLE no. 1002217) during the construction of a sensory garden. No significant archaeological remains were uncovered.

2 Introduction (Fig 1)

This report presents the results of archaeological monitoring and recording at Castle Park, Colchester, Essex which was carried out from the 1st November 2016 to the 17th January 2017. The work was commissioned by Ian Baalham, Colchester Borough Council during construction of a sensory garden, and was undertaken by Colchester Archaeological Trust (CAT).

In response to consultation with Colchester Borough Council Planning Services (CBCPS), Colchester Borough Council Archaeological Advisor Jess Tipper advised that in order to establish the archaeological implications of this work, a scheme of archaeological investigation in accordance with paragraphs 128, 129 and 132 of the *National Planning Policy Framework* (DCLG 2012) should be undertaken.

In addition to the wsi, all fieldwork and reporting was done in accordance with English Heritage's *Management of Research Projects in the Historic Environment (MoRPHE)* (English Heritage 2006), and with *Standards for field archaeology in the East of England* (EAA **14** and **24**). This report mirrors standards and practices contained in the Institute for Archaeologists' *Standard and guidance for archaeological watching brief* (CIfA 2014a) and *Standard and guidance for the collection, documentation, conservation and research of archaeological materials* (CIfA 2014b).

3 Archaeological background

The following archaeological background draws on the major published sources for Colchester archaeology (listed below), the Colchester Historic Environment Record (CHER) and the Essex Historic Environment Record (EHER).

The Sensory Garden in Castle Park forms part of the garden on the north side of Hollytrees house Museum, a Grade I listed building dating to 1718 (SMR no. 31233). The Sensory Garden was originally laid out in 1953 as part of Colchester's Coronation celebrations. A further major refurbishment was carried out in 1992 involving local artists. Colchester Borough Council proposes to refurbish the existing garden and incorporate new seating, pergolas and a water feature.

Hollytrees' garden originally sloped gradually to the north, becoming a meadow running down to the town wall. By 1768 a map drawn by local architect James Deane for Rev. Philip Morant's "The History and Antiquities of Colchester" showed that formal gardens had been laid out. Landscaping was undertaken to achieve this, making the ground level and creating a shallow terrace with a low brick retaining wall at the north end.

Colchester Castle Park is a site of great archaeological importance and is a Scheduled Monument (Essex No. 1). In the Roman period, the area of the sensory garden lay in insula 23 of the Roman town. Immediately to the west is insula 22, the largest and most important insula in the town, which was dominated by the Temple of Claudius, the earliest stone and mortar building in Britain (Drury, 1984; SMR no. 12223). To the north, in insula 15, recorded Roman remains include town houses which were excavated by Mortimer Wheeler, and a building once identified as a mithraeum but which is now thought to have been a waterworks. The principal published source for these discoveries is Roman Colchester (Hull, 1958). In the Medieval period, the remains of the Roman temple were used as a foundation for the Norman castle (SMR no. 12224), and much of what is now the park came within the ramparts defining the castle bailey (Drury, 1982).

4 Results

Archaeological monitoring at Castle Park was carried out on a series of occasions between November 2016 to January 2017 as and when new groundworks were carried out in the process of constructing a sensory garden. All groundworks were undertaken by the contractor under archaeological supervision.

On the 1st November 2016, a CAT archaeologist attended the excavation of a curved footing for a pergola. The footing trench measured approximately 13m in length, 0.5m in width and 0.5m in depth. Excavation occurred through a layer of tarmac-covered concrete (L1, 0.1m thick) onto a layer of modern crush (L2, 0.065m thick). L2 sealed a layer of modern sand (L3, 0.04m thick) which in turn sealed a modern make-up/dump layer (L4, excavated to a depth of 0.3m). Concrete footings from a now-demolished garden wall were uncovered at both ends of the trench. Nothing of archaeological significance was detected.



Photograph 1 South end of back trench - looking east

On the 3rd November 2016, a CAT archaeologist was present at the excavation of a further footing trench situated in parallel to that dug on the 1st. The trench measured approximately 23m in length, 0.5m in width and 0.8m in depth, and was excavated through the same stratigraphy detailed above. No significant archaeological horizons were encountered.

On the 8th November 2016, a CAT archaeologist supervised the excavation of around 0.3m in depth from the area of a test pit located immediately to the east of the pergola, which had been dug during archaeological investigations during 2014 (see CAT Report 814). The excavation of a further foundation footing for a set of steps leading to the northern entrance of the sensory garden was also overseen. The trenching measured approximately 26m in length and 0.3m in depth, and was excavated through modern topsoil. No significant archaeological remains were uncovered.

On 14th November 2016, a CAT archaeologist was present during the excavation of a soakaway pit towards the southern end of the sensory garden. It measured 0.8m by 0.8m and was excavated to a depth of 0.65m. Excavations occurred through modern mixed ground of dark grey sandy-silt with common peg-tile, slate, animal bone, pottery fragments and clay pipe, none of which was retained.

On 17th January 2017, a CAT archaeologist attended the excavation of a pit to accommodate a water feature. It measured 2m by 2m and 0.8m in depth. Excavation

occurred through modern mixed ground. No significant archaeological horizons were encountered.

5 Finds

No significant finds were recovered.

6 Discussion

No significant archaeological horizons were identified during monitoring as groundworks only disturbed modern layers.

7 Acknowledgements

CAT thanks Ian Baalham, Colchester Borough Council for commissioning and funding the work. The project was managed by C Lister. Fieldwork was carried out by S Carter, A Wightman and C Lister. The project was monitored for the CBCPS by Jess Tipper.

8 References

Note: all CAT reports, except for DBAs, are available online in PDF format at <u>http://cat.essex.ac.uk</u>

CAT Report 814	2015	Archaeological investigations in Upper Castle Park, Colchester, Essex: April 2014-January 2015
ClfA	2014a	Standard and Guidance for an archaeological watching brief
ClfA	2014b	Standard and guidance for the collection, documentation, conservation and research of archaeological materials
DCLG	2012	National Planning Policy Framework
Drury, P J	1982	'Aspects of the origins and development of Colchester Castle', Archaeological Journal 139
Drury, P J	1984	'The temple of Claudius at Colchester reconsidered', Britannia 15
English Heritage	2006	Management of Research Projects in the Historic Environment (MoRPHE)
Gurney, D	2003	Standards for field archaeology in the East of England. East Anglian Archaeology Occasional Papers 14 (EAA 14).
Hull, M.R.	1958	Roman Colchester RRCSAL 20
Medlycott, M	2011	Research and archaeology revisited: A revised framework for the East of England. East Anglian Archaeology Occasional Papers 24 (EAA 24)

9 Abbreviations and glossary

CAT	Colchester Archaeological Trust
CBC	Colchester Borough Council
CBCPS	Colchester Borough Council Planning Services
CHER	Colchester Historic Environment Record (previously UAD,
	Urban Archaeological Database)
ClfA	Chartered Institute for Archaeologists
EHER	Essex Historic Environment Record
layer (L)	distinct or distinguishable deposit of soil
medieval	period from AD 1066 to c 1500
modern	period from c AD 1800 to the present
NGR	National Grid Reference
peg-tile	rectangular thin tile with peg-hole(s) used mainly for roofing, first appeared c
	AD1200 and continued in use to present day, but commonly post-medieval
	to modern
Roman	the period from AD 43 to c AD 410
section	(abbreviation sc or Sx) vertical slice through feature/s or layer/s
wsi	written scheme of investigation

10 Contents of archive

Finds: n/a **Paper and digital record** One A4 document wallet containing: The report (CAT Report 1132) Original site record (wsi) Site digital photos and log, attendance register

11 Archive deposition

The paper and digital archive is currently held by the Colchester Archaeological Trust at Roman Circus House, Roman Circus Walk, Colchester, Essex, CO2 7GZ, but will be permanently deposited with Colchester Museum under accession code: COLEM: 2017.105

© Colchester Archaeological Trust 2017

Distribution list

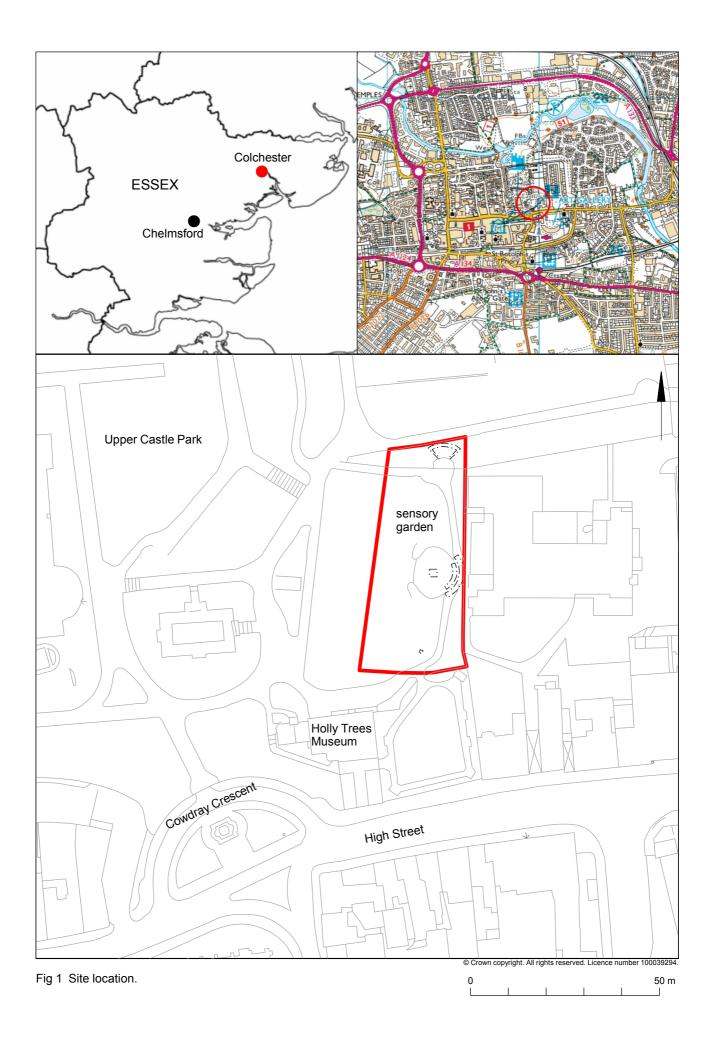
Ian Baalham, Colchester Borough Council Jess Tipper, Colchester Borough Council Planning Services Essex Historic Environment Record

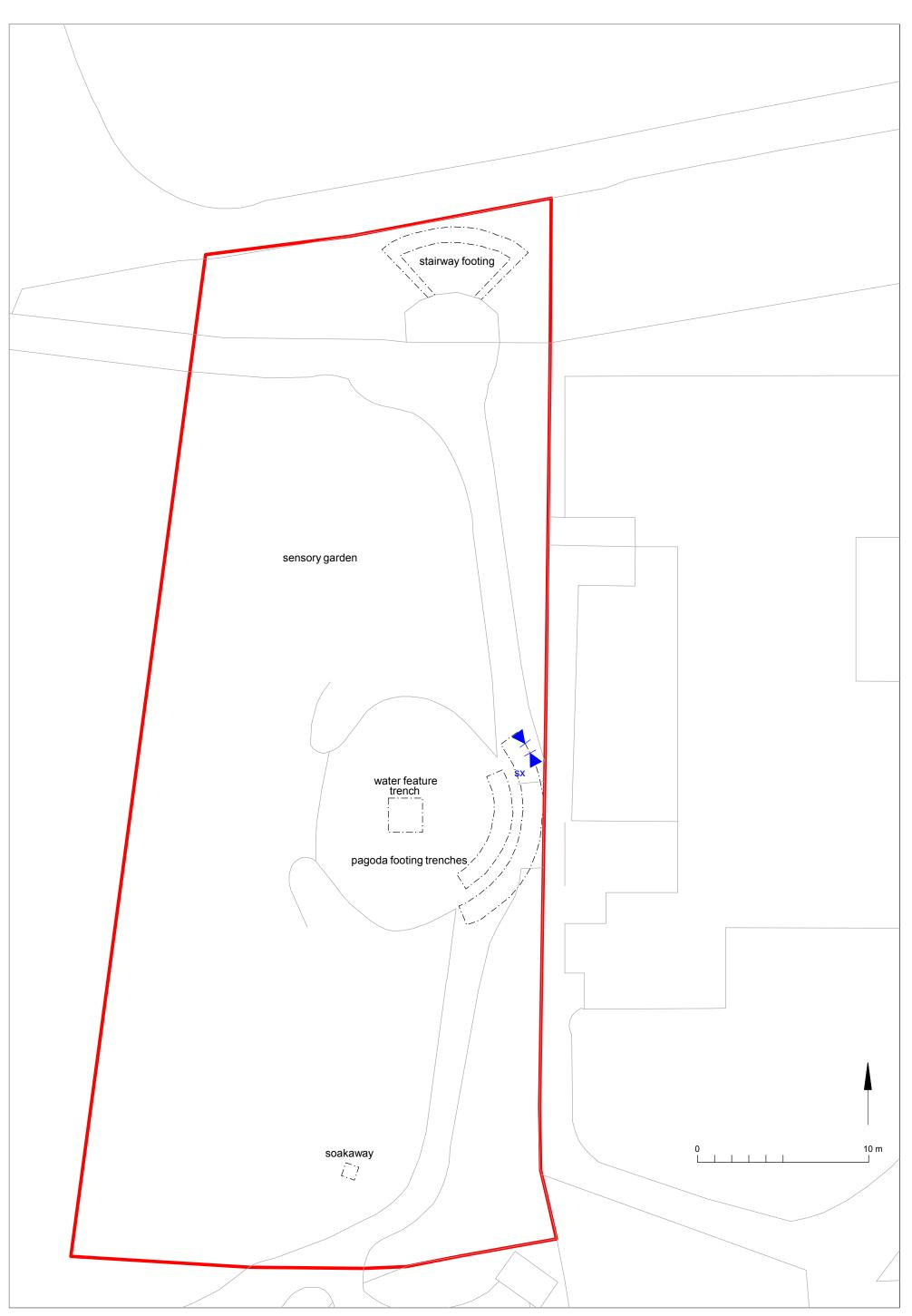


Colchester Archaeological Trust Roman Circus House, Roman Circus Walk, Colchester, Essex, CO2 7GZ

tel.: 01206 501785 *email:* <u>lp@catuk.org</u>

Checked by: Philip Crummy Date: 25.7.2017





© Crown copyright. All rights reserved. Licence number 100039294.

Fig 2 Results

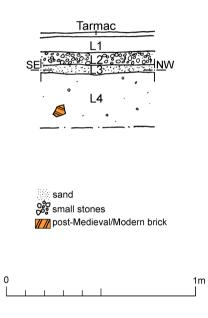


Fig 3 Representative Section

Essex Historic Environment Record/ Essex Archaeology and History

Summary sheet

Address	Essex, CO1 1UG	ory Garden), Colchester,
Parish:	Colchester	District: Colchester
NGR:	TM TL 99965 25311 (centre)	Site code: CAT project ref.: 16/10e CHER ref: ECC 4026 OASIS ref: colchest3-290063
<i>Type of work:</i> Monitoring and recording		<i>Site director/group:</i> Colchester Archaeological Trust
Date of 1st Nove 2017	work: ember 2016 – 17th January	<i>Size of area investigated:</i> 0.14 ha
Colchest	n of curating museum: er museum n code: COLEM: 2017.105	Funding source: Borough Council
<i>Further</i> no	seasons anticipated?	Related CHER/SMR numbers:
Final rep	port: CAT Report 1132	
Periods	represented: modern	
Archaeolo scheduleo significan	d monument, NHLE no. 1002217) c t archaeological remains were unco	s carried out at Castle Park, Colchester (a luring the construction of a sensory garden. No overed.
Previou	<i>s summaries/reports:</i> None	
CBC mo	nitor: Jess Tipper	
Keyword	ds: -	Significance: -
Author of Dr Elliott	of summary:	<i>Date of summary:</i> July 2017

OASIS DATA COLLECTION FORM: England

List of Projects L| Manage Projects | Search Projects | New project | Change your details | HER coverage | Change country | Log out

Printable version

OASIS ID: colchest3-290063

Project details

Archaeological monitoring and recording at Castle Park (Sensory Garden), Colchester, Essex, CO1 1UG Project name Short description of the Archaeological monitoring and recording was carried out at Castle Park, Colchester (a scheduled monument, NHLE no. 1002217) during the construction of a sensory garden. No significant archaeological remains were uncovered. project Start: 01-11-2016 End: 17-01-2017 Project dates Previous/future work No / Not known Any associated project 16/10e - Contracting Unit No. reference codes Any associated project ECC4026 - HER event no. reference codes Any associated project COLEM: 2017.105 - Museum accession ID reference codes Type of project Recording project Site status Scheduled Monument (SM) Current Land use Other 14 - Recreational usage Monument type N/A None Significant Finds N/A None **Project location**

Country	England
Site location	ESSEX COLCHESTER COLCHESTER Castle Park (Sensory Garden)
Postcode	CO1 1UG
Study area	0.14 Hectares
Site coordinates	TL 99965 25311 51.88990252937 0.906255511133 51 53 23 N 000 54 22 E Point

Project creators

Name of Organisation	Colchester Archaeological Trust
Project brief originator	CBC Archaeological Officer
Project design originator	Chris Lister
Project director/manager	Chris Lister
Project supervisor	Chris Lister
Type of sponsor/funding body	Borough Council

Project archives

Physical Archive Exists?	No
Digital Archive recipient	Colchester Museum
Digital Archive ID	COLEM: 2017.105
Digital Contents	"Stratigraphic"
Digital Media available	"Images raster / digital photography"
Paper Archive recipient	Colchester Museum
Paper Archive ID	COLEM: 2017.105
Paper Contents	"Stratigraphic"
Paper Media available	"Context sheet", "Miscellaneous Material", "Photograph", "Plan", "Report"
	Exists? Digital Archive recipient Digital Archive ID Digital Contents Digital Media available Paper Archive recipient Paper Archive ID Paper Contents

Project bibliography

Publication typeGrey literature (unpublished document/manuscript)TitleArachaeological monitoring and recording at Castle Park (Sensory Garden), Colchester, Essex, CO1 1UG: November 2016 - January
2017Author(s)/Editor(s)Hicks, E.Other bibliographic
detailsCAT Report 1132Date2017Issuer or publishedColchester Archaeological Trust

Place of issue or Colchester publication A-4 loose-leaf ringbound Description URL http://cat.essex.ac.uk/

Entered by Laura Pooley (Ip@catuk.org) 25 July 2017 Entered on



 Please e-mail Historic England for OASIS help and advice

 © ADS 1996-2012 Created by Jo Gilham and Jen Mitcham, email Last modified Wednesday 9 May 2012

 Cite only: http://www.oasis.ac.uk/form/print.cfm?id=291256 for this page