Archaeological evaluation at Watersplace Farmhouse, Watersplace, Wareside, Hertfordshire, SG12 7QQ

January 2018



by Dr Elliott Hicks figures by Ben Holloway and Sarah Carter

fieldwork by Ben Holloway with Sarah Carter

commissioned by Hester Dalton, Sworders on behalf of Nicholas Buxton

NGR: TL 38340 14298 (centre) Planning ref.: 3/17/1946/FUL CAT project ref.: 17/11h OASIS ref.: colchest3-300248



Colchester Archaeological Trust

Roman Circus House, Roman Circus Walk, Colchester, Essex, CO2 7GZ

tel.: 01206 501785 email: lp@catuk.org

CAT Report 1218 January 2018

Contents

1	Summary	1
2	Introduction	1
3	Archaeological background	1
4	Aims	2
5	Results	2
6	Finds	2
7	Conclusion	2
8	Acknowledgements	3
9	References	3
	Abbreviations and glossary	3
11	Contents of archive	4
12	Archive deposition	4

Figures after p4

HHER summary sheet

CAT WSI

OASIS summary sheet

List of photographs and figures

Cover: working shot

Photograph 1 Trench shot, looking south-west

Fig 1 Fig 2 Site location in relation to the proposed development (dashed blue)

2

- **Evaluation results**
- Fig 3 Representative section

1 Summary

An archaeological evaluation (one trial-trench) was carried out at Watersplace Farmhouse, Watersplace, Wareside, Hertfordshire in advance of the part demolition of the existing barn and the erection of a new grain store for agricultural holding. The site is located near to a 15th-century manor house, and to a planned farm constructed in the 19th century which has antecedents dating back to the 14th century. Despite being located in an area of archaeological interest, no significant archaeological remains were uncovered.

2 Introduction (Fig 1)

This is the archive report for an archaeological evaluation by trial-trenching at Watersplace Farmhouse, Watersplace, Wareside, Hertfordshire which was carried out on 16th January 2018. The work was commissioned by Hester Dalton of Sworders on behalf of Mr Nicholas Buxton in advance of the part demolition of the existing barn and the erection of a new grain store for agricultural holding, and was carried out by Colchester Archaeological Trust (CAT).

In response to consultation with Hertfordshire County Council Environmental Resource Planning (HCCERP), Historic Environment Advisor Simon Wood advised that in order to establish the archaeological implications of this application, the applicant should be required to commission a scheme of archaeological investigation in accordance with the *National Planning Policy Framework* (DCLG 2012). This was to take the form of archaeological monitoring of all groundworks.

In response to this condition a written scheme of investigation (WSI) was prepared by CAT (CAT, 2017) and agreed with the Historic Environment Advisor. All work was carried out in accordance with this WSI.

In addition to the WSI, all fieldwork and reporting was done in accordance with English Heritage's *Management of Research Projects in the Historic Environment (MoRPHE)* (English Heritage 2006), and with *Standards for field archaeology in the East of England* (EAA **14** and **24**). This report mirrors standards and practices contained in the Institute for Archaeologists' *Standard and guidance for archaeological field evaluation* (CIfA 2014a) and *Standard and guidance for the collection, documentation, conservation and research of archaeological materials* (CIfA 2014b).

3 Archaeological background

The following archaeological background draws on the Hertfordshire Historic Environment Record accessed via the Heritage Gateway.

The proposed development is located close to the manor house and farm at Watersplace Farm to the east of Ware. The former is a Grade II listed late medieval (15th century) timber-framed manor house (HER 13015) associated with Sir Henry Bourchier (d.1492). The latter is a 19th-century planned farm (HER 13386) which had a medieval precursor, presumably linked to the manor house.

The 1845 Tithe Map shows the farm in its earlier irregular layout, with farm buildings clustered around a roughly rectangular yard, prior to the replacement by the planned farm. The origins of a farm at this location may even precede the 15th-century manor house, as place name evidence suggests that it was the home of William atte Watre, documented in 1331 and 1354 (Gover, Mawer and Stenton 1938).

4 Aims

Archaeological evaluation was undertaken at Watersplace Farm to ascertain the extent of any existing archaeological deposits which exist at the site, and to determine whether further investigations are necessary.

5 Results (Figs 2-4)

One trial trench was excavated within the development site. It measured 13m in length and 1.8m in width. It was excavated through post-medieval/modern topsoil (L1, 0.29-0.34m thick, firm, moist medium grey/brown silty-clay) on to naturally-deposited soils (L2, firm, moist medium orange/black clay, encountered at a depth of 0.29-0.34m bcgl). A sondage was excavated to ensure that the natural had been reached.

No significant archaeological remains were uncovered.



Photograph 1 Trench shot – looking south-west

6 Finds

A single fragment of peg-tile was retrieved from L1, but was not retained.

7 Conclusion

Despite being located in an area of archaeological interest, no significant archaeological remains were uncovered.

8 Acknowledgements

CAT thanks Hester Dalton of Sworders and Mr Nicholas Buxton for commissioning and funding the work. The project was managed by C Lister, fieldwork was carried out by B Holloway with S Carter. Figures are by B Holloway and S Carter. The project was monitored for Hertfordshire County Council by Simon Wood.

9 References

Note: all CAT reports, except for DBAs, are available online in PDF format at http://cat.essex.ac.uk

Brown, D H	2011	Archaeological Archives – a guide to best practice in creation, compilation, transfer and curation. Second Edition. Archaeologica Archives Forum (AAF)				
Brown, N and Glazenbrook, J.	2000	Research and Archaeology: a frame work for the Eastern Counties 2 Research agenda and strategy, East Anglian Archaeological, occasional papers 8 (EAA 8)				
CAT	2014	Health & Safety Policy				
CAT	2017	Written Scheme of Investigation (WSI) for an archaeological evaluation at Watersplace Farmhouse, Watersplace, Wareside, Hertfordshire, SG12 7QQ				
CIfA	2014a	Standard and Guidance for an archaeological evaluation				
ClfA	2014b	Standard and guidance for the collection, documentation, conservation and research of archaeological materials				
ClfA	2014c	Standard and guidance for the creation, compilation, transfer and deposition of archaeological archives.				
DCLG	2012	National Planning Policy Framework				
English Heritage	2006	Management of Research Projects in the Historic Environment (MoRPHE)				
Gover, J E B, Mawer, A and Stenton, F M	1938	The Place – Names of Hertfordshire (English Place-Name Society, Volume XV)				
Gurney, D	2003	Standards for field archaeology in the East of England. East Anglian Archaeology Occasional Papers 14 (EAA 14).				
Hertfordshire Museums	2017	Hertfordshire Archaeological Archive Standards: A countywide standard for the creation, compilation, and transfer of archaeological archives in Hertfordshire.				
Medlycott, M	2011	Research and archaeology revisited: A revised framework for the East of England. East Anglian Archaeology Occasional Papers 24 (EAA 24)				

10 Abbreviations and glossary

Appreviations and glossary							
CAT	Colchester Archaeological Trust						
CIfA	Chartered Institute for Archaeologists						
context	specific location of finds on an archaeological site						
ECC	Essex County Council						
ECCPS	Essex County Council Place Services						
EHER	Essex Historic Environment Record						
feature (F)	an identifiable thing like a pit, a wall, a drain: can contain 'contexts'						
HCCERP	Hertfordshire County Council Environmental Resource Planning						
layer (L)	distinct or distinguishable deposit (layer) of material						
medieval	period from AD 1066 to c 1500						
modern	period from c AD 1800 to the present						
natural	geological deposit undisturbed by human activity						
NGR	National Grid Reference						
OASIS	Online AccesS to the Index of Archaeological InvestigationS,						
	http://oasis.ac.uk/pages/wiki/Main_						
peg-tile	rectangular thin tile with peg-hole(s) used mainly for roofing, first appeared c						
	AD1200 and continued in use to present day, but commonly post-medieval to						
	modern						
post-medieval	period from c AD 1500 to c 1800						
wsi	written scheme of investigation						

11 Contents of archive

Finds: none retained
Paper and digital record

One A4 document wallet containing: The report (CAT Report 1218)

ECC evaluation brief, CAT written scheme of investigation Original site record (feature and layer sheets, finds record, plans)

Site digital photos and log, architectural plans, attendance register, risk assessment

12 Archive deposition

The paper and digital archive is currently held by the Colchester Archaeological Trust at Roman Circus House, Roman Circus Walk, Colchester, Essex CO2 7GZ, but will be permanently deposited with Ware Museum under accession code: 17/11h.

© Colchester Archaeological Trust 2018

Distribution list:

Hester Dalton, Sworders Mr Nicholas Buxton Simon Wood, Hertfordshire County Council Environmental Resource Planning Hertfordshire Historic Environment Record



Colchester Archaeological Trust

Roman Circus House, Roman Circus Walk, Colchester, Essex. CO2 7GZ

tel.: 01206 501785 email: lp@catuk.org

Checked by: Philip Crummy Date: 25.01.2018

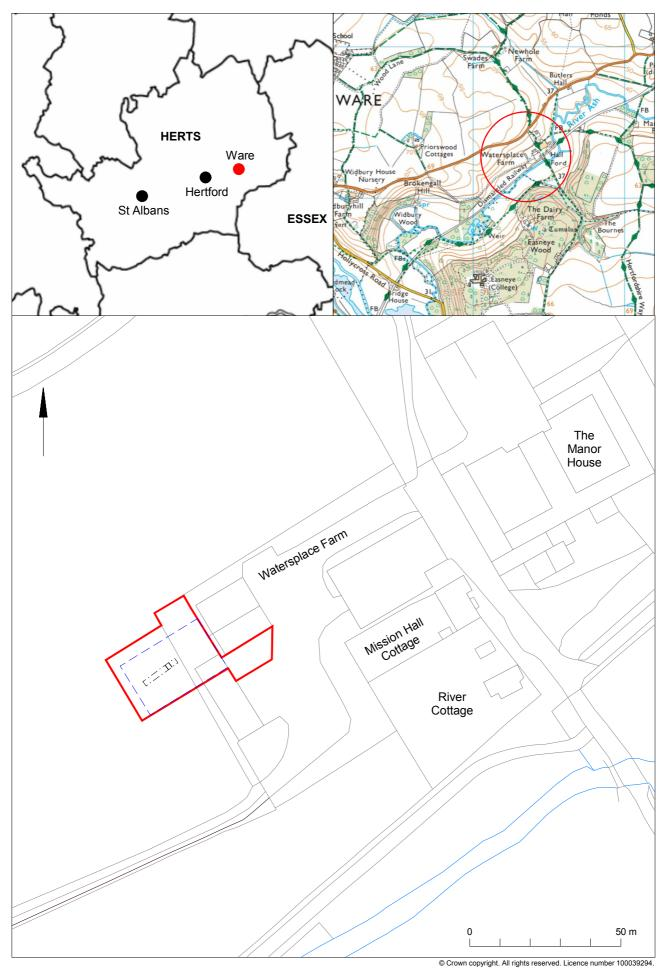
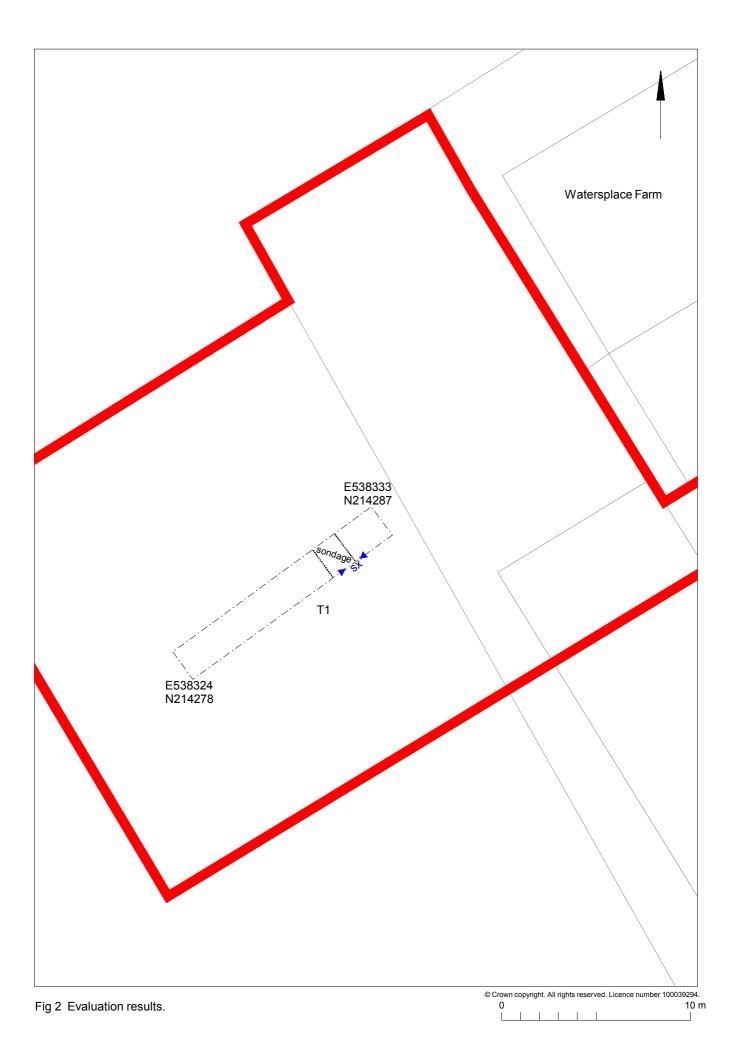


Fig 1 Site location in relation to the proposed development (dashed blue).



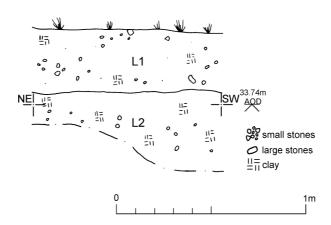


Fig 3 Representative section.

APPENDIX

HERTFORDSHIRE HISTORIC ENVIRONMENT RECORD SUMMARY SHEET

Site name and address: Watersplace Farm, Watersplace, Wareside, Hertfordshire, SG12 7QQ								
County: Hertfordshire		District: East Hertfordshire						
Village/Town: Wareside		Parish: Wareside						
Planning application reference: 3/17/1946/FUL								
HER Enquiry reference:								
Funding source: Developer								
Nature of application: Part demolition of existing barn and the erection of a new grain store for agricultural holding								
Present land use: Field								
Size of application area: 0.		Size of area investigated: 23.4m ²						
NGR (to 8 figures minimum	n): TL 38340 1	14298 (centre)						
Site code (if applicable): CAT project code 17/11h								
Site director/organisation: Colchester Archaeological Trust (CAT)								
Type of work: Archaeological evaluation								
Date of work:	Start:		Finish:					
January 2018	16th January		16th January 2018					
Location of finds & site archive/curating museum: Ware Museum								
Related HER Nos: HER 13	015, 13386	Periods represented: none						
Relevant previous summaries/reports: n/a								
Summary of fieldwork results: An archaeological evaluation (one trial-trench) was carried out at Watersplace Farmhouse, Watersplace, Wareside, Hertfordshire in advance of the part demolition of the existing barn and the erection of a new grain store for agricultural holding. The site is located near to a 15th-century manor house, and to a planned farm constructed in the 19th century which has antecedents dating back to the 14th century. Despite being located in an area of archaeological interest, no significant archaeological remains were uncovered.								
Author of summary: Elliott I	Author of summary: Elliott Hicks Date of summary: 18.1.2018							

OASIS DATA COLLECTION FORM: England

List of Projects | Manage Projects | Search Projects | New project | Change your details | HER coverage | Change country | Log out

Printable version

OASIS ID: colchest3-300948

Project details

Project name Archaeological evaluation at Watersplace Farmhouse, Watersplace,

Wareside, Hertfordshire, SG12 7QQ

Short description An archaeological evaluation (one trial-trench) was carried out at Watersplace of the project Farmhouse, Watersplace, Wareside, Hertfordshire in advance of the part

demolition of the existing barn and the erection of a new grain store for agricultural holding. The site is located near to a 15th-century manor house, and to a planned farm constructed in the 19th century which has antecedents

dating back to the 14th century. Despite being located in an area of archaeological interest, no significant archaeological remains were

uncovered.

Project dates Start: 16-01-2018 End: 16-01-2018

Previous/future

work

No / Not known

Any associated project reference

codes

17/11h - Contracting Unit No.

Type of project Field evaluation

Site status None

Current Land use Cultivated Land 4 - Character Undetermined

Methods & techniques

""Sample Trenches""

Development type Rural commercial
Prompt Planning condition

Position in the planning process

After full determination (eg. As a condition)

Project location

Country England

Site location HERTFORDSHIRE EAST HERTFORDSHIRE WARESIDE Watersplace

Farmhouse

Postcode SG12 7QQ Study area 0.09 Hectares

Site coordinates

TL 38340 14298 51.809709134159 0.006926730956 51 48 34 N 000 00 24 E

Point

Height OD / Depth Min: 33.79m Max: 33.82m

Project creators

Name of Organisation Colchester Archaeological Trust

Project brief originator

none

Project design originator

Laura Pooley

Project

Chris Lister

director/manager

Project supervisor Mark Baister

Type of

Owner

sponsor/funding

body

Project archives

Physical Archive Exists?

No

Digital Archive

Ware Museum

recipient Digital Media

available

"Images raster / digital photography", "Survey"

Paper Archive recipient

Ware Museum

Paper Media available

"Context sheet", "Drawing", "Miscellaneous Material", "Photograph", "Report"

Project bibliography 1

Grey literature (unpublished document/manuscript)

Publication type

Title Archaeological evaluation at Watersplace Farmhouse, Watersplace,

Wareside, Hertfordshire, SG12 7QQ

Author(s)/Editor(s) Hicks, E.

Other bibliographic CAT Report 1218

details

Date 2018

Issuer or publisher Colchester Archaeological Trust

Place of issue or publication

Colchester

Description A4 loose-leaf ringbound **URL** http://cat.essex.ac.uk/

Entered by Elliott Hicks (lp@catuk.org)

Entered on 30 January 2018

OASIS:

Please e-mail Historic England for OASIS help and advice © ADS 1996-2012 Created by Jo Gilham and Jen Mitcham, email Last modified Wednesday 9 May 2012 Cite only: http://www.oasis.ac.uk/form/print.cfm?id=307596 for this page