Archaeological evaluation at Manor House Farm, Brentwood Road, Bulphan, Upminster, Essex, RM14 3TJ

January 2018



by Dr Elliott Hicks figures by Ben Holloway and Sarah Carter

fieldwork by Ben Holloway with Sarah Carter and Adam Tuffey

commissioned by Michael Norcross on behalf of Smart Planning Ltd

NGR: TQ 64515 86120 (centre) Planning ref.: 15/00183/FUL CAT project ref.: 16/02g ECC code: THMF16 Thurrock Museum accession code: tbc OASIS ref.: colchest3-242917



Colchester Archaeological Trust Roman Circus House, Roman Circus Walk, Colchester, Essex, CO2 7GZ

tel.: 01206 501785 email: <u>lp@catuk.org</u>

CAT Report 1225 February 2018

Contents

| 1 | Summary | 1 |
|---------------------------|----------------------------|----------|
| 2 | Introduction | 1 |
| 3 | Archaeological background | 1 |
| 4 | Aim | 2 |
| 5 | Results | 2 |
| 6 | Finds | 4 |
| 7 | Discussion | 4 |
| 8 | Acknowledgements | 4 |
| 9 | References | 4 |
| 10 | Abbreviations and glossary | 4 |
| 11 | Contents of archive | 5 |
| 12 | Archive deposition | 5 |
| Appendix 1 Context list 6 | | |
| Figures after p6 | | after p6 |

OASIS summary sheet

List of photographs, maps and figures

Cover: site shot

| Photograph 1 T1 trench shot, looking W | 3 |
|--|---|
| Photograph 2 T2 trench shot, looking NNE | 3 |
| Map 1 1805 map of East Tilbury, Essex | 1 |
| Map 2 1876 OS map (surveyed 1865-6), Essex LXXVI | 2 |
| Fig 1 Site location | |

Fig 2 Trench results Fig 3 Representative sections

1 Summary

An archaeological evaluation (six trial-trenches) was carried out at Manor House Farm, Brentwood Road, Bulphan, Upminster, Essex in advance of the construction of storage units, a stable yard and six residential dwellings. The evaluation uncovered the remains of a collection of nineteenth-century cow sheds which formerly stood at this site.

2 Introduction (Fig 1)

This is the archive report for an archaeological evaluation by trial-trenching at Manor House Farm, Brentwood Road, Bulphan, Upminster, Essex which was carried out on 25th-26th January 2018. The work was commissioned by Michael Norcross of Smart Planning Ltd in advance of the construction of storage units, a stable yard and six residential dwellings and was undertaken by Colchester Archaeological Trust (CAT).

In response to consultation with Essex County Council Place Services (ECCPS), Historic Environment Advisor Richard Havis advised that in order to establish the archaeological implications of this application, the applicant should be required to commission a scheme of archaeological investigation in accordance with the *National Planning Policy Framework* (DCLG 2012).

All archaeological work was carried out in accordance with a *Brief for historic buildingrecording, archaeological trial trenching and excavation* detailing the required archaeological work, written by Richard Havis (ECCPS 2015), and a written scheme of investigation (WSI) prepared by CAT in response to the brief and agreed with ECCPS (CAT 2017).

In addition to the brief and WSI, all fieldwork and reporting was done in accordance with English Heritage's *Management of Research Projects in the Historic Environment* (*MoRPHE*) (English Heritage 2006), and with *Standards for field archaeology in the East of England* (EAA **14** and **24**). This report mirrors standards and practices contained in the Institute for Archaeologists' *Standard and guidance for archaeological field evaluation* (CIfA 2014a) and *Standard and guidance for the collection, documentation, conservation and research of archaeological materials* (CIfA 2014b).

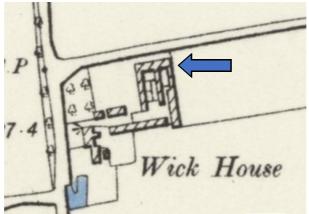
3 Archaeological background

The following archaeological background draws on the Essex Historic Environment Record (EHER) held at Essex County Council, County Hall, Chelmsford, Essex.



Map 1 1805 map of East Tilbury, Essex

Cartographic evidence shows that the proposed development will impact on historic farm buildings dating to the post-medieval period associated with Wick House, a house formerly standing at this site which was extant from at least the early nineteenth century (see Map 1 above). There is also the potential of encountering remains of a much earlier farm complex on the site. During the nineteenth century, a complex of cow sheds was erected on the site (see Map 2 below). According to the present owner of the property, these cow sheds burnt down during the 1950s, and a new barn was built in their stead.



Map 2 1898 OS map (surveyed 1895), Essex LXXVI.NW. The cow sheds are indicated by the blue arrow.

The EHER shows that a World War II road barrier existed to the north of the site on Doesgate Lane (EHER 21503) associated with a bombing decoy airfield further to the east (EHER 16682).

4 Aim

The aim of the archaeological evaluation was to ascertain the extent of any surviving archaeological deposits that may exist on site.

5 **Results** (Figs 2-3, photographs 1-2)

Six trial-trenches totalling 177m in length were machine excavated under the supervision of a CAT archaeologist.

Trench 1 (T1): 27m long by 1.8m wide

T1 was excavated through a layer of modern concrete and crush (L5, c 0.19-0.25m thick) and subsoil (L2, c 0.18-0.21m thick) onto natural (L3, encountered at a depth of c 0.39-0.44m bcgl). T1 was excavated within the barn which now stands at this site.

Post-medieval/modern building foundations F1 were uncovered at the eastern end of the trench. They comprised of a brick structure with concrete flooring and a ceramic drain pipe. Another modern building foundation, F2, also composed of a brick structure and concrete flooring, was uncovered at the western end of the trench.

Trench 2 (T2): 30m long by 1.8m wide

T2 was excavated through L5 (c 0.17-0.21m thick) and a modern chalk yard surface (L6, c 0.15-0.22m thick) onto L3. The trench was truncated by modern services and disturbance in several places. T2 was excavated within the barn which now stands at this site.

Modern wall F3 was found towards the northern end of the trench. It was composed of frogged bricks, indicating that it was constructed around or after the mid nineteenth century. Modern concrete surface F4, similar to that of F1, was uncovered midway along the trench. Possibly underlying F4 was F5, a post-medieval/modern gravel surface consolidated with peg-tiles.

Trench 3 (T3): 30m long by 1.8m wide

T3 was excavated through L5 (c 0.3-0.32m thick) and L2 (c 0.08-0.14m thick) onto L3.

Post-medieval/modern gravel surface F6, equivalent to F5, was uncovered at the eastern end of the trench.



Photograph 1 T1 trench shot – looking west

Photograph 2 T2 trench shot – looking north north-east

Trench 4 (T4): 30m long by 1.8m wide

T4 was excavated through modern surface/crush (L1, c 0.16-0.23m thick, friable/firm, dry/moist sandy-silt and fragmented rubber overlying tarpaulin and crush) through L2 (c 0.35-0.43m thick) onto L3 (encountered at a depth of 0.58-0.6m bcgl).

No significant archaeological remains were encountered.

Trench 5 (T5): 30m long by 1.8m wide

T5 was excavated through L1 (c 0.04-0.09m thick) and buried topsoil (L4, c 0.33-0.44m thick) onto L3 (encountered at a depth of 0.42-0.48m bcgl).

No significant archaeological remains were encountered.

Trench 6 (T6): 30m long by 1.8m wide

T6 was excavated through L1 and L2 onto L3.

No significant archaeological remains were encountered.

6 Finds

No archaeological finds were recovered.

7 Discussion

Archaeological excavations at Manor House Farm uncovered some remains of the cow sheds attached to the former Wick House indicated in OS mapping of the area compiled during the 1890s (see Map 2 above). No other remains of archaeological significance were found.

8 Acknowledgements

CAT thanks Michael Norcross of Smart Planning for commissioning and funding the work. The project was managed by C Lister, fieldwork was carried out by B Holloway with S Carter and A Tuffey. Figures are by B Holloway and S Carter. The project was monitored for ECCPS by Richard Havis.

9 References

Note: all CAT reports, except for DBAs, are available online in PDF format at http://cat.essex.ac.uk

| <u>http://cat.essex.ac.uk</u> | | |
|-------------------------------|-------|--|
| CAT | 2014 | Health & Safety Policy |
| CAT | 2016 | Written Scheme of Investigation (WSI) for archaeological evaluation at Manor House Farm, Brentwood Road, Bulphan, Upminster, Essex, RM14 3TJ |
| ClfA | 2014a | Standard and Guidance for archaeological evaluation |
| CIfA | 2014b | Standard and guidance for the collection, documentation, conservation and research of archaeological materials |
| DCLG | 2012 | National Planning Policy Framework |
| ECC | 2015 | Brief for historic building recording, archaeological trial trenching and excavation at Manor House, Doesgate Lane, Bulphan, Richard Havis, March 2015 |
| English Heritage | 2006 | Management of Research Projects in the Historic Environment (MoRPHE) |
| Gurney, D | 2003 | Standards for field archaeology in the East of England. East Anglian Archaeology Occasional Papers 14 (EAA 14). |
| Medlycott, M | 2011 | Research and archaeology revisited: A revised framework for the East of England. East Anglian Archaeology Occasional Papers 24 (EAA 24) |

10 Abbreviations and glossary

| CAT | Colchester Archaeological Trust |
|---------------|---|
| ClfA | Chartered Institute for Archaeologists |
| | • |
| context | specific location of finds on an archaeological site |
| ECC | Essex County Council |
| ECCHEA | Essex County Council Historic Environment Advisor |
| ECCPS | Essex County Council Place Services |
| EHER | Essex Historic Environment Record |
| feature (F) | an identifiable thing like a pit, a wall, a drain: can contain 'contexts' |
| layer (L) | distinct or distinguishable deposit (layer) of material |
| modern | period from c AD 1800 to the present |
| natural | geological deposit undisturbed by human activity |
| NGR | National Grid Reference |
| OASIS | Online AccesS to the Index of Archaeological InvestigationS, |
| | http://oasis.ac.uk/pages/wiki/Main |
| post-medieval | from c AD 1500 to c 1800 |
| | |

section(abbreviation sx or Sx) vertical slice through feature/s or layer/swsiwritten scheme of investigation

11 Contents of archive

Finds: n/a Paper and digital record One A4 document wallet containing: The report (CAT Report 1225) ECC evaluation brief, CAT written scheme of investigation Original site record (feature and layer sheets, finds record, plans) Site digital photos and log, architectural plans, attendance register, risk assessment

12 Archive deposition

The paper and digital archive is currently held by the Colchester Archaeological Trust at Roman Circus House, Roman Circus Walk, Colchester, Essex CO2 7GZ, but will be permanently deposited with Thurrock Museum under accession code, tbc.

© Colchester Archaeological Trust 2018

Distribution list:

Michael Norcross, Smart Planning Ltd ECC Place Services Historic Environment Advisor Essex Historic Environment Record, Essex County Council



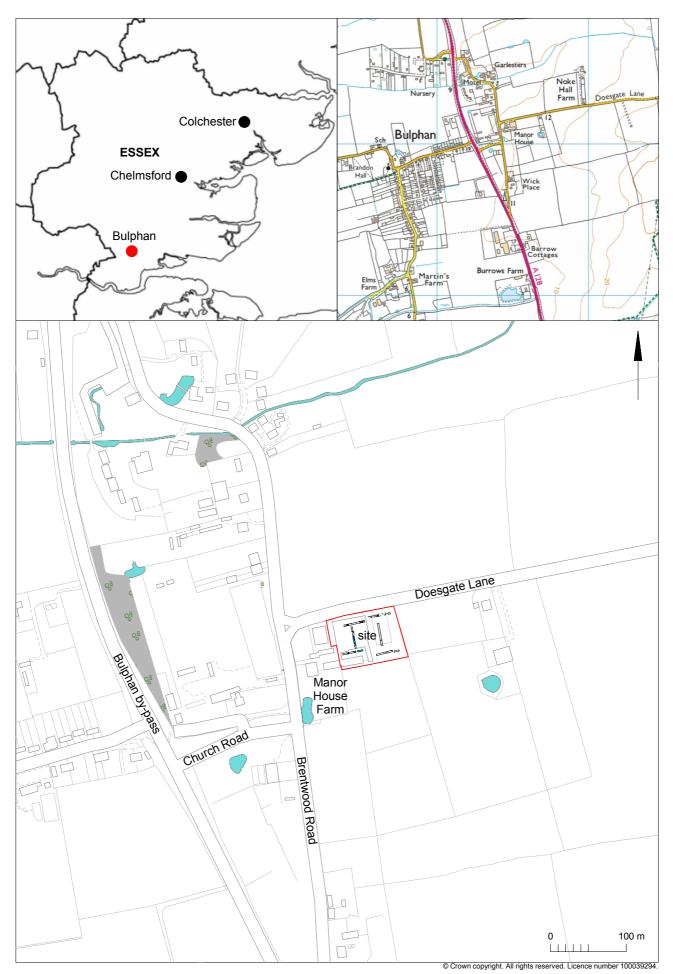
Colchester Archaeological Trust Roman Circus House, Roman Circus Walk, Colchester, Essex, CO2 7GZ

tel.: 01206 501785 email: <u>lp@catuk.org</u>

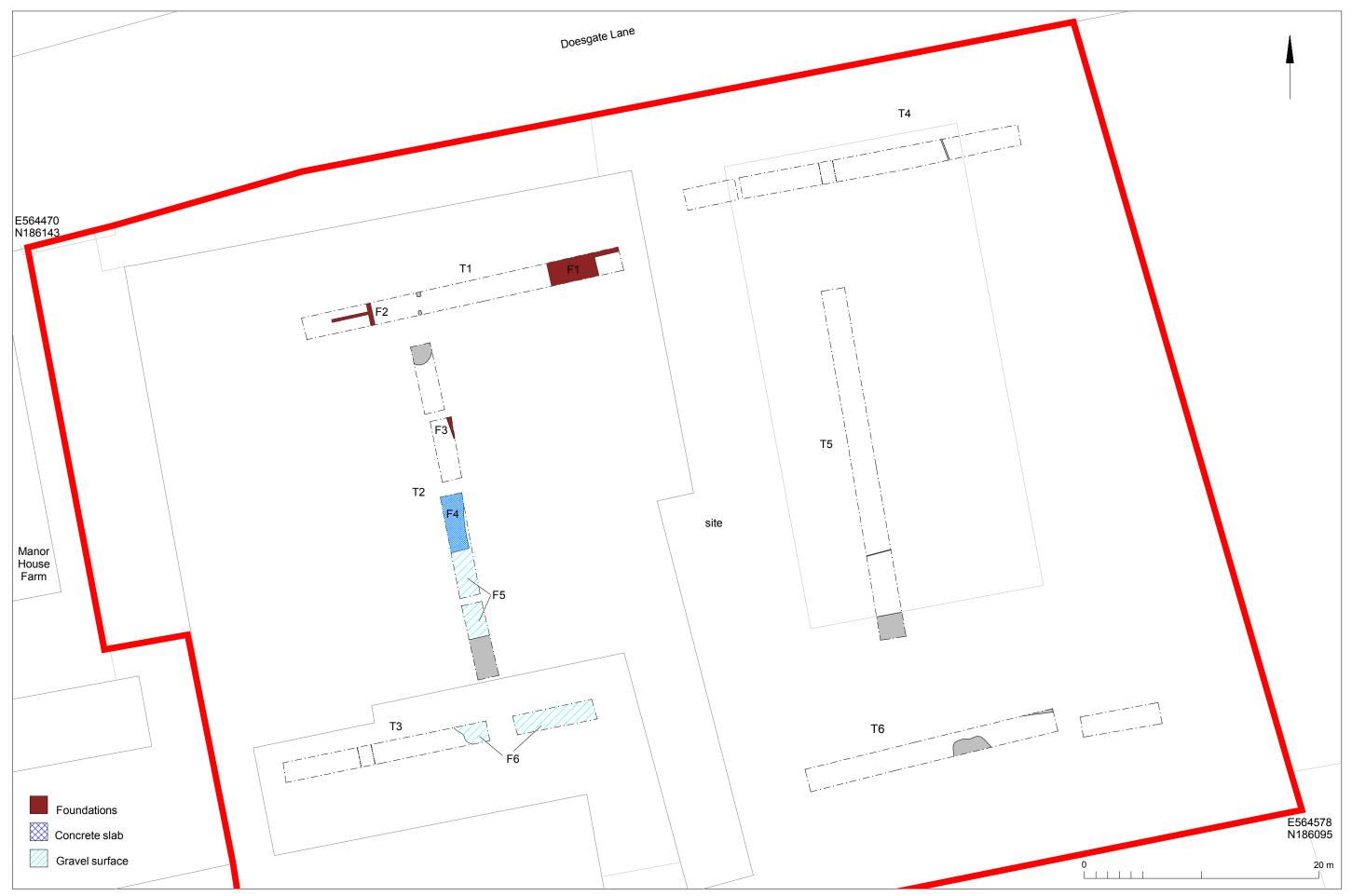
Checked by: Philip Crummy Date: 9.2.2018

| Context | Context | Description | Date |
|--------------|---------------------------------|--|---------------------------|
| number F1 | type Building foundations | Brick structure with concrete flooring | Post-medieval / modern |
| F2 | Building foundations | Brick structure with concrete flooring and wooden posts | Modern |
| F3 | Wall | Constructed from frogged bricks | Modern |
| F4 | Concrete surface | Concrete floor surface | Modern |
| F5 | Gravel surface | Gravel floor surface | Post-medieval / modern |
| F6 | Gravel surface | Gravel floor surface | Post-medieval / modern |
| L1 | Modern surface / crush | Friable/firm, dry/moist sandy-silt and fragmented rubber overlying tarpaulin and crush | Modern |
| L2 | Subsoil | Firm, medium yellow/grey/brown silty-clay with >1% tile fleck inclusions and occasional stone piece inclusions | Undatable |
| L3 | Natural | Friable/firm, dry/moist medium yellow/grey clay | Post-glacial |
| L4 | Buried topsoil | Friable dark brown silty-loam with .2% brick and >2% tile fleck inclusions | Undatable |
| L5 | Concrete / crush | Modern concrete/crush layer | Modern |
| L6 | Yard surface | Chalk surface | Modern |

Appendix 1 Context list



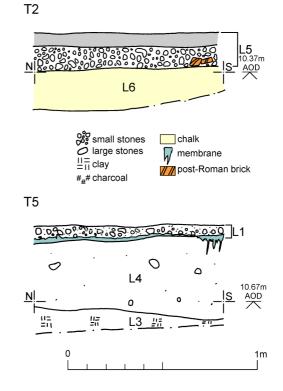




© Crown copyright. All rights reserved. Licence number 100039294.



L5 <u>9.90m</u> ### <u>الا</u> مالك <u>9.90</u>m **∗* 。**L2 ≝ ≝≣ E 0 0 ÿ ij . 17





E

Ō.

监

<u>_</u>77

Τ4



00000

L2

27

¥7

٥

. 00

퀞

، آ<u>ت</u>

OASIS DATA COLLECTION FORM: England

List of Projects L| Manage Projects | Search Projects | New project | Change your details | HER coverage | Change country | Log out

Printable version

OASIS ID: colchest3-242917

Project details

Project name Archaeological evaluation at Manor House Farm, Brentwood Road, Bulphan, Upminster, Essex, RM14 3TJ Short description An archaeological evaluation (six trial-trenches) was carried out at Manor House Farm, Brentwood Road, Bulphan, Upminster, Essex in advance of the construction of storage units, a stable yard and six residential dwellings. The evaluation uncovered the remains of a collection of of the project nineteenth-century cow sheds which formerly stood at this site. Project dates Start: 25-01-2018 End: 26-01-2018 Previous/future No / Not known work Any associated 16/02g - Contracting Unit No. project reference codes Any associated 15/00183/FUL - Planning Application No. project reference codes THMF16 - HER event no. Any associated project reference codes Type of project Field evaluation Site status None Current Land use Other 15 - Other Monument type FOUNDATIONS Post Medieval Monument type FOUNDATIONS Modern Monument type WALL Modern CONCRETE SURFACE Modern Monument type GRAVEL SURFACE Post Medieval Monument type GRAVEL SURFACE Modern Monument type ""Sample Trenches"" Methods & techniques Development type Housing estate Development type Farm infrastructure (e.g. barns, grain stores, equipment stores, etc.) Prompt Planning condition Position in the After full determination (eg. As a condition) planning process

Project location

| Country | England |
|-------------------|--|
| Site location | ESSEX THURROCK BULPHAN Manor House Farm, Brentwood Road |
| Postcode | RM14 3TJ |
| Study area | 6650 Square metres |
| Site coordinates | TQ 64515 86120 51.549436065118 0.373050007507 51 32 57 N 000 22 22 E Point |
| Height OD / Depth | Min: 9.8m Max: 10.65m |

Project creators

| Name of Organisation | Colchester Archaeological Trust |
|------------------------------------|---------------------------------------|
| Project brief originator | HEM Team Officer, ECC |
| Project design originator | Laura Pooley |
| Project director/manager | Chris Lister |
| Project supervisor | Ben Holloway |
| Type of sponsor/funding body | Developer |
| Name of sponsor/funding body | Michael Norcross / Smart Planning Ltd |
| | |

Project archives

Physical Archive No Exists?

| Digital Archive recipient | Thurrock Museum |
|------------------------------|--|
| Digital Archive ID | TBC |
| Digital Media available | "Images raster / digital photography","Survey" |
| Paper Archive recipient | Thurrock Museum |
| Paper Archive ID | TBC |
| Paper Media available | "Context sheet","Drawing","Miscellaneous Material","Photograph","Report" |

Project bibliography 1

| | Grey literature (unpublished document/manuscript) |
|-----------------------------------|--|
| Publication type | |
| Title | Archaeological evaluation at Manor House Farm, Brentwood Road, Bulphan, Upminster, Essex, RM14 3TJ |
| Author(s)/Editor(s) | Hicks, E. |
| Other bibliographic details | CAT Report 1225 |
| Date | 2018 |
| lssuer or publisher | Colchester Archaeological Trust |
| Place of issue or publication | Colchester |
| Description | A4 loose-leaf ringbound |
| URL | http://cat.essex.ac.uk/ |
| | |
| Entered by | Laura Pooley (lp@catuk.org) |
| Entered on | 9 February 2018 |

 Please e-mail Historic England for OASIS help and advice

 © ADS 1996-2012 Created by Jo Gilham and Jen Mitcham, email Last modified Wednesday 9 May 2012

 Cite only: http://www.oasis.ac.uk/form/print.cfm?id=308843 for this page