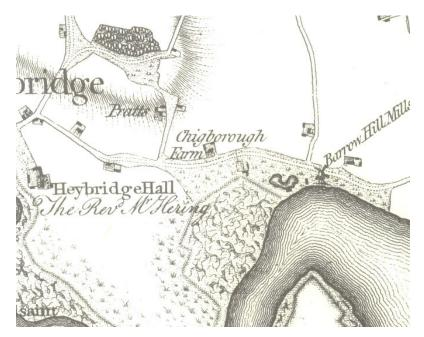
Archaeological evaluation on land at Chigborough Farm, Chigborough Road, Little Totham, Essex, CM9 4RE

March 2019



by Dr Elliott Hicks figures by Chris Lister, Ben Holloway and Emma Holloway

fieldwork by Ben Holloway with Robin Mathieson and Bronagh Quinn

commissioned by Mr Andy Bilby on behalf of Lambton & Jackson

NGR: TL 87833 08217 (centre) Planning ref.: 18/01215/FUL & 18/05136/DET CAT project ref.: 19/021 ECC code: LTCF19 Colchester Museum accession code: COLEM 2019.15 OASIS ref.: colchest3-343896



Colchester Archaeological Trust Roman Circus House, Roman Circus Walk, Colchester, Essex, CO2 7GZ

tel.: 01206 501785 email: <u>eh2@catuk.org</u>

CAT Report 1393 March 2019

Contents

1	Summary	1
2	Introduction	1
3	Archaeological background	1
4	Aim	2
5	Results	2
6	Finds	3
7	Conclusion	3
8	Acknowledgements	3
9	References	3
10	Abbreviations and glossary	4
11	Contents of archive	5
12	Archive deposition	5

Figures

after p5

OASIS summary sheet

List of photographs and figures

Cover: extract from Chapman and André's map of Essex, 1777

Photograph 1 T2 trench shot, looking NNE

3

- Fig 1Site locationFig 2ResultsFig 3Feature and representative sections

1 Summary

An archaeological evaluation (two trial-trenches) was carried out on land at Chigborough Farm, Chigborough Road, Little Totham, in advance of the construction of a smokehouse. A single linear feature, which may be associated with a nearby cropmark complex, was uncovered.

2 Introduction (Fig 1)

This is the archive report for an archaeological evaluation by trial-trenching on land at Chigborough Farm, Chigborough Road, Little Totham, Essex which was carried out on 7th March 2019. The work was commissioned by Mr Andy Bilby on behalf of Lambton & Jackson in advance of the construction of a smokehouse and was undertaken by Colchester Archaeological Trust (CAT).

In response to consultation with Essex County Council Place Services (ECCPS), Historic Environment Advisor Maria Medlycott advised that in order to establish the archaeological implications of this application, the applicant should be required to commission a scheme of archaeological investigation in accordance with the *National Planning Policy Framework* (MHCLG 2018).

All archaeological work was carried out in accordance with a *Brief for trial-trenching and excavation*, detailing the required archaeological work, written by Maria Medlycott (ECCPS 2019), and a written scheme of investigation (WSI) prepared by CAT in response to the brief and agreed with ECCPS (CAT 2019).

In addition to the brief and WSI, all fieldwork and reporting was done in accordance with English Heritage's *Management of Research Projects in the Historic Environment* (*MoRPHE*) (English Heritage 2006), and with *Standards for field archaeology in the East of England* (EAA **14** and **24**). This report mirrors standards and practices contained in the Institute for Archaeologists' *Standard and guidance for archaeological field evaluation* (CIfA 2014a) and *Standard and guidance for the collection, documentation, conservation and research of archaeological materials* (CIfA 2014b).

3 Archaeological background

The following archaeological background draws on the Essex Historic Environment Record (EHER) held at Essex County Council, County Hall, Chelmsford, Essex (which can be accessed online via <u>http://www.heritagegateway.org.uk</u>).

The site sits within the coastal landscape of the Blackwater estuary. The Blackwater river valleys cuts through a plateau of London boulder clay with superficial river terrace deposits of sand and gravel. Evidence recorded on the EHER tells us the area surrounding the Blackwater estuary contains a large amount of multi-period archaeology. Cropmarks have been recorded through aerial photography on land east of Slough House Farm to the northwest of the site (EHER 7905), south of Church Lane to the north (EHER 8906), northwest of Little London Farm (EHER 16438), Chappel Farm to the northeast (EHER 7909) and the Chigborough Farm area (EHER 7864). All of the cropmark plots include evidence interpreted as pits, ring-ditches, linear features and enclosures. Some of these cropmarks have been investigated by amateur groups, and others by Essex Field Archaeology Unit (FAU) in advance of mineral extraction. Key sites are summarised below.

Chigborough Farm is a Historic England Grade II listed building (HA 1146818) with a rear range dating to the 15th century (EHER 38933). The farmland surrounding the farm contains complex cropmarks including intersecting enclosures, linear features, trackways and post-holes (EHER 7864). A small excavation was carried out in 1981-2, and during 1988-90, FAU conducted monitoring and excavations on land scheduled for mineral extraction east of the farmhouse. These investigations revealed significant

archaeological remains from multiple periods of occupation. Key Neolithic features include a waterway, a gully of a hut and possible post-hole structures. Significant middle Neolithic pottery was retrieved. Bronze Age features included enclosed field systems, and some contained Deverel-Rimbury pottery. There were Iron Age ditches which were recut in Roman times, as well as Roman post-hole structures, pits, a well and field systems. Roman finds included fine ware and flue tile, which could suggest that the remains of a substantial building, such as a villa, lie nearby. A large post-hole building in the shape of a boat was recorded. Although no dating material was recovered, it was thought to be Anglo-Saxon based on the shape (EHER 7865-8). For summaries of fieldwork results and key finds, see EAH **15**, 140, EAH **17**, 147 and EAA **82**, 59-109.

Rook Hall is a Historic England Grade II listed building (HA 1111024) with a rear range dating to the 16th century (EHER 38934). Although no cropmarks are present in the area around Rook Hall, archaeological monitoring in advance of mineral extraction revealed substantial remains. Subsequent excavations in two areas revealed multiple periods of occupation. Within the first area, most of the earlier features date from the Late Bronze Age to Early Iron Age, with some Iron Age and Roman features including ditched trackways. Evidence of Anglo-Saxon domestic occupation and artisanal activity included hearths and six sunken-floored buildings (*Grubenhäuser*). At least three cremation burials were recorded and Deverel-Rimbury ware and Iron Age Darmsden-Linton ware pottery were recovered. The second excavation area contained a prehistoric causewayed boundary, substantial Late Iron Age-Roman boundary ditches, enclosures and trackways and Anglo-Saxon sunken-floored buildings (EHER 7916-9). For summaries of fieldwork results and key finds, see EAH 14, 140, EAH 15, 167, EAH 16, 94-99 and 131, EAH 17, 160.

To the northeast of the site on land south of Chappel Farm, monitoring of the topsoil strip revealed ditches, pits and post-holes. Excavations uncovered evidence of multiperiod occupation from the upper Palaeolithic era to the Roman period, which included five Early or Middle Iron Age roundhouses. For summaries of fieldwork results see EAH **34**, 241 and EAH **35**, 145.

4 Aim

The aim of the archaeological evaluation was to record the extent of any surviving archaeological deposits, and to assess the archaeological potential of the site to allow the ECCHEA to determine if further investigation is required.

5 Results (Figs 2-6)

Two trial-trenches, one 12m long by 2m wide, the other 6m long by 2m wide, were machine-excavated under the supervision of a CAT archaeologist.

Three layers were recorded. Modern topsoil (L1, c 0.15-0.23m thick, friable, dry dark grey/brown loam) sealed subsoil (L2, 0.26-0.41m thick, firm, dry medium/dark grey/brown silt), beneath which lay natural (hard, dry light grey/brown sandy-clay with 20% gravel and 15% stones).

No significant archaeological remains were identified in trench T1.

Trench 2 (T2):

Ditch F1 was 0.46m wide and 0.14m deep and lay on a N-S alignment.



Photograph 1 T2 trench shot, looking north northeast (incorrectly designated T1 in photo)

6 Finds

There were no finds.

7 Conclusion

Despite being located in an archaeologically-significant area, only a single linear feature was uncovered during this evaluation. This feature corresponds with a N-S aligned cropmark located immediately to the northeast of the site (see EAA **82**, 1998, 60, fig. 47). No finds were recovered from this feature, however, and does not therefore give any indication as to the possible date of the cropmark complexes which surround the site.

8 Acknowledgements

CAT thanks Andy Bilby and Lambton & Jackson for commissioning and funding the work. The project was managed by C Lister with fieldwork carried out by B Holloway with R Mathieson and B Quinn. Figures are by B Holloway and E Holloway. The project was monitored for ECCPS by Maria Medlycott.

9 References

Note: all CAT reports, except for DBAs, are available online in PDF format at http://cat.essex.ac.uk

Brown, N & Glazebrook, J	2000	Research and Archaeology: A Framework for the Eastern Counties 2. Research agenda and strategy. East Anglian Archaeology Occasional Paper 8 (EAA 8)
CAT	2018	Health & Safety Policy
CAT	2019	Written Scheme Investigation (WSI) for archaeological trial-trenching and excavation on land at Chigborough Farm, Chigborough Road, Little Totham, Essex, CM9 4RE

ClfA	2014a	Standard and Guidance for archaeological evaluation
ClfA	2014b	Standard and guidance for the collection, documentation,
EAA 82	1998	conservation and research of archaeological materials Excavations at Chigborough Farm' by M Waughman, from
	1000	Archaeology and the Landscape in the lower Blackwater Valley, by S
		Wallis and M Waughman
EAH 14	1982	Little Totham, Chigborough Farm' by P Adkins in <i>Essex Archaeology</i>
	1000	and History 14 , 140
EAH 15	1983	'Little Totham, Rook Hall' by P Adkins in <i>Essex Archaeology and</i> <i>History</i> 15 , 167
EAH 16	1984-5	'Rook Hall' by P Atkins, N Brown, P Murphy and D Priddy in Essex
		Archaeology and History 16 , 94-99
		'Great Totham/Little Totham/Goldhanger, Rook Hall' by P Adkins in
		Essex Archaeology and History 16 , 131
EAH 17	1986	Goldhanger, not on loomweights from site 1 Chigborough Farm' by S
		Tyler in Essex Archaeology and History 17 , 147-8.
		'Goldhanger, Rook Hall' by P Adkins in <i>Essex Archaeology and History</i> 17 , 160
EAH 34	2003	Little Totham, Chappel Farm by A Robertson in Essex Archaeology
		and History 34, 241
EAH 35	2004	'Little Totham, Chappel Farm' by A Robertson in Essex Archaeology
	0040	and History 35 , 145
ECCPS	2019	Brief for trial trenching and excavation at Land at Chigborough Farm, Chigborough Road, Little Totham, by M Medlycott
English	2006	Management of Research Projects in the Historic Environment
Heritage	2000	(MoRPHE)
Gurney, D	2003	Standards for field archaeology in the East of England. East Anglian
		Archaeology Occasional Papers 14 (EAA 14).
Medlycott, M	2011	Research and archaeology revisited: A revised framework for the East
		of England. East Anglian Archaeology Occasional Papers 24 (EAA
MHCLG	2018	24) National Planning Policy Framework. Ministry of Housing,
	2010	Communities and Local Government.

10 Abbreviations and glossary

Anglo-Saxon	period from c 500 – 1066
Bronze Age	period from c 2500 – 700 BC
CAT	Colchester Archaeological Trust
ClfA	
-	Chartered Institute for Archaeologists
context	specific location of finds on an archaeological site
ECC	Essex County Council
ECCHEA	Essex County Council Historic Environment Advisor
ECCPS	Essex County Council Place Services
EHER	Essex Historic Environment Record
feature (F)	an identifiable thing like a pit, a wall, a drain: can contain 'contexts'
Iron Age	period from 700 BC to Roman invasion of AD 43
layer (L)	distinct or distinguishable deposit (layer) of material
medieval	period from AD 1066 to c 1500
modern	period from <i>c</i> AD 1800 to the present
natural	geological deposit undisturbed by human activity
Neolithic	period from c 4000 – 2500 BC
NGR	National Grid Reference
OASIS	Online AccesS to the Index of Archaeological InvestigationS,
•••••	http://oasis.ac.uk/pages/wiki/Main
Palaeolithic	period <i>c</i> 800,000 BC to <i>c</i> 10,000BC
prehistoric	pre-Roman
Roman	the period from AD 43 to c AD 410
section	(abbreviation sx or Sx) vertical slice through feature/s or layer/s
wsi	written scheme of investigation
WSI	WILLEH SOLEHIE OF HIVESUYAUOH

11 Contents of archive

Finds: n/a Paper and digital record One A4 document wallet containing: The report (CAT Report 1393) ECC evaluation brief, CAT written scheme of investigation Original site record (feature and layer sheets, finds record, plans) Site digital photos and log Digital record The report (CAT Report 1386) CBC evaluation brief, CAT written scheme of investigation Site digital photographs, thumbnails and log Graphic files Survey data

12 Archive deposition

The paper and digital archive is currently held by the Colchester Archaeological Trust at Roman Circus House, Roman Circus Walk, Colchester, Essex CO2 7GZ, but will be permanently deposited with Colchester Museum under accession code: COLEM 2019.15.

© Colchester Archaeological Trust 2019

Distribution list:

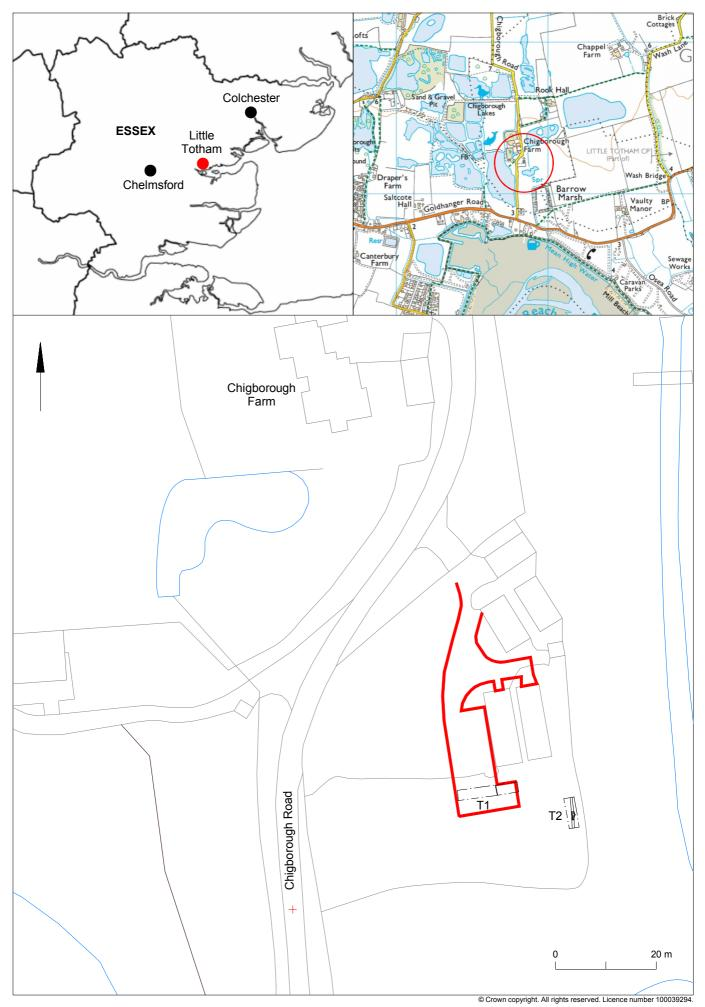
Mr Andy Bilby Lambton & Jackson ECC Place Services Historic Environment Advisor Essex Historic Environment Record, Essex County Council

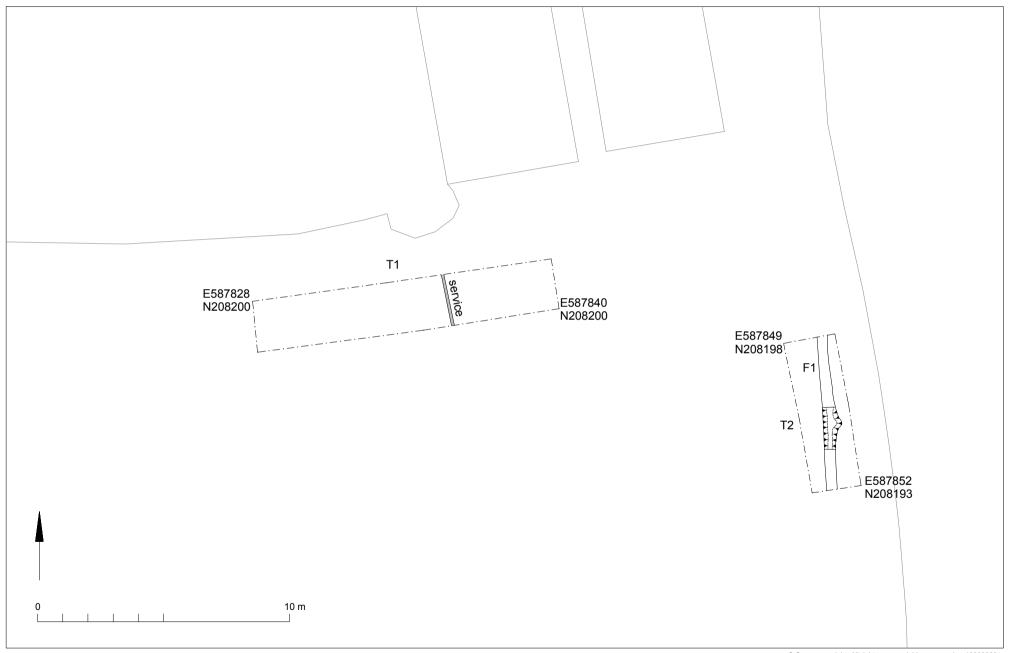


Colchester Archaeological Trust Roman Circus House, Roman Circus Walk, Colchester, Essex, CO2 7GZ

tel.: 01206 501785 email: <u>eh2@catuk.org</u>

Checked by: Philip Crummy Date: 29.03.2019







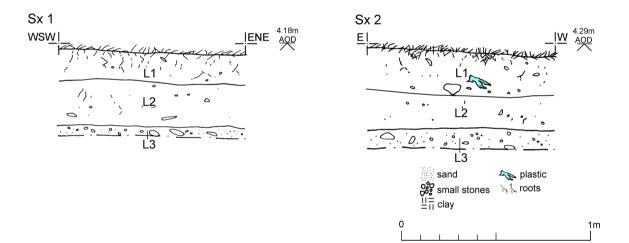


Fig 3 Feature and representative sections.

OASIS DATA COLLECTION FORM: England

List of Projects | Manage Projects | Search Projects | New project | Change your details | HER coverage | Change country | Log out

Printable version

OASIS ID: colchest3-343896

Project details

Project name	Archaeological trial-trenching and excavation at Land at Chigborough Farm, Chigborough Road, Little Totham, Essex, CM9 4
Short description of the project	An archaeological evaluation (two trial-trenches) was carried out on land at Chigborough Farm, Chigborough Road, Little Totham, in advance of the construction of a smokehouse. A single linear feature, which may be associated with a nearby cropmark complex, was uncovered.
Project dates	Start: 07-03-2019 End: 07-03-2019
Previous/future work	Yes / Not known
Any associated project reference codes	18/01215/FUL - Planning Application No.
Any associated project reference codes	2019/02L - Contracting Unit No.
Any associated project reference codes	COLEM: 2019.15 - Museum accession ID
Any associated project reference codes	LTCF19 - HER event no.
Type of project	Field evaluation
Site status	None
Current Land use	Other 3 - Built over
Monument type	DITCH Uncertain
Methods & techniques	"Targeted Trenches"
Development type	Rural commercial
Prompt	National Planning Policy Framework - NPPF
Position in the planning process	After full determination (eg. As a condition)

Project location

Country	England
Site location	ESSEX MALDON LITTLE TOTHAM Land at Chigborough Farm, Chigborough Road, Little Totham, Essex
Postcode	CM9 4RE
Study area	0.03 Hectares
Site coordinates	TL 87833 08217 51.740607477763 0.7208838592 51 44 26 N 000 43 15 E Point
Height OD / Depth	Min: 3.71m Max: 3.87m

Project creators

Colchester Archaeological Trust
HEM Team Officer, ECC
Emma Holloway
Chris Lister
Ben Holloway
Owner
Lambton & Jackson

Project archives

Physical Archive Exists?	No
Digital Archive recipient	Colchester Museum
Digital Archive ID	COLEM: 2019.15
Digital Media available	"Images raster / digital photography","Survey","Text"
Paper Archive recipient	Colchester Museum
Paper Archive ID	COLEM: 2019.15
Paper Media available	"Context sheet","Drawing","Photograph","Report"

Project bibliography 1

Publication type	Grey literature (unpublished document/manuscript)
Title	Archaeological evaluation on land at Chigborough Farm, Little Totham, Essex, CM9 4RE: March 2019
Author(s)/Editor(s)	Hicks, E.
Other bibliographic details	CAT Report 1393
Date	2019

Issuer or publisher	Colchester Archaeological Trust
Place of issue or publication	Colchester
Description	A4 loose-leaf ring-bound
URL	http://cat.essex.ac.uk
Entered by	Dr Elliott Hicks (eh2@catuk.org)
Entered on	28 March 2019

OASIS:

Please e-mail Historic England for OASIS help and advice © ADS 1996-2012 Created by Jo Gilham and Jen Mitcham, email Last modified Wednesday 9 May 2012 Cite only: http://www.oasis.ac.uk/form/print.cfm?id=347149 for this page

Cookies Privacy Policy