# Archaeological monitoring at Little Jenkins, Jenkins Lane, Great Hallingbury, Essex, CM22 7QL

# March 2020



# by Dr Elliott Hicks

figures by Chris Lister, Ben Holloway and Sarah Carter fieldwork by Ben Holloway

# commissioned by Nick Bridger

NGR: TL 49988 19924 (centre) Planning ref.: UTT/18/1740/FUL & UTT/19/2402/FUL

CAT project ref.: 20/02i ECC code: LJGH20

Saffron Walden Museum accession code: SAFWM: 2020.33

OASIS ref.: colchest3-386355



**Colchester Archaeological Trust** 

Roman Circus House, Roman Circus Walk, Colchester, Essex, CO2 7GZ

tel.: 01206 501785 email: <u>eh2@catuk.org</u>

CAT Report 1542 April 2020

## **Contents**

1	Summary	1
2	Introduction	1
3	Archaeological background	1
4	Aims	2
5	Results	2
6	Finds	3
7	Discussion	3
8	Acknowledgements	3
9	References	3
10	Abbreviations and glossary	4
11	Contents of archive	4
12	Archive deposition	4

Figures after p5

OASIS summary sheet

# List of photographs, maps and figures

Cover: site shot

Photograph 1	Stripped area, looking northwest	3
Map 1 Map 2	Extract from Chapman and André's map of Essex, 1777 Extract from OS map, 1875	2 2
Fig 1 Fig 2	Site location Site location in relation to the proposed development an on the 1875 OS map	d the farm buildings
Fig 3 Fig 4	Monitoring results Representative section	

## 1 Summary

Archaeological monitoring was carried out at Little Jenkins, Jenkins Lane, Great Hallingbury, Essex during groundworks for a two-storey showroom and storage building with offices above. In spite of being located in an archaeologically-sensitive area, no archaeological deposits or material were encountered.

#### 2 Introduction (Fig 1)

This is the report for archaeological monitoring at Little Jenkins, Jenkins Lane, Great Hallingbury, Essex which was carried out on 25th March 2020. The work was commissioned by Nick Bridger during groundworks for a two-storey showroom and storage building with offices above, and was undertaken by Colchester Archaeological Trust (CAT).

In response to consultation with Essex County Council Place Services (ECCPS), Historic Environment Advisor Richard Havis advised that in order to establish the archaeological implications of this application, the applicant should be required to commission a scheme of archaeological investigation in accordance with the *National Planning Policy Framework* (MHCLG 2019).

All archaeological work was carried out in accordance with a *Brief for Archaeological Monitoring and Excavation at Little Jenkins, Great Hallingbury*, detailing the required archaeological work, written by Richard Havis (ECCPS 2019), and a written scheme of investigation (WSI) prepared by CAT in response to the brief and agreed with ECCPS (CAT 2020).

All fieldwork and reporting was done in accordance with English Heritage's *Management of Research Projects in the Historic Environment (MoRPHE)* (English Heritage 2006), and with *Standards for field archaeology in the East of England* (EAA **14** and **24**). This report mirrors standards and practices contained in the Institute for Archaeologists' *Standard and guidance for archaeological field excavation* (CIfA 2014a) and *Standard and guidance for the collection, documentation, conservation and research of archaeological materials* (CIfA 2014b).

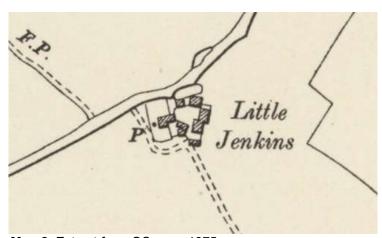
#### 3 Archaeological background

The following archaeological background draws on the Brief and the Essex Historic Environment Record (EHER) held at Essex County Council, County Hall, Chelmsford, Essex (accessible to the public via <a href="http://www.heritagegateway.org.uk">http://www.heritagegateway.org.uk</a>).

The Historic Environment Record shows that the proposed development lies with an area of known archaeological deposits as it is located within the farmstead of Little Jenkins, which possibly has its origins in the medieval period. Little Jenkins is a 16th-century grade II listed timber-framed house (EHER 38022; NHLE no. 1365621). The earliest cartographic evidence for the farmstead is Chapman and André's map of 1777, which depicts four buildings at the site (Map 1). The first edition Ordnance Survey Map of 1875 shows that by this point a number of ancillary buildings had been erected to the east of the house (Map 2), the largest of which is likely to have been a typical multi-bay Essex Barn. The complex looks unusual for the post-medieval period and may have originated in the medieval period. The footprint of the new building partially overlay the original locations of the putative barn and another outbuilding.



**Map 1** Extract from Chapman and André's map of Essex, 1777



Map 2 Extract from OS map, 1875

#### 4 Aim

Archaeological monitoring was undertaken to excavate and record any archaeological deposits which were exposed by the groundworks.

## **5 Results** (Figs 2-3)

On 25th March 2020, a CAT archaeologist observed the reduction of an area measuring 68.3m² to accommodate the new building. An archaeologist monitored the groundworks until they reached the natural geological horizon, some 0.45m below current ground level (bcgl). Footings for the new building were to be subsequently dug into the natural.

Three layers were recorded. A modern yard surface (L1, c 0.3m thick, firm, clinker and ash with frequent slate, glass and china fragments) overlay modern hoggin (L2, c 0.1m thick, firm, moist medium yellow/grey sand) which in turn sealed natural (L3, firm, moist yellow/grey clay with frequent chalk flecks).

No archaeological features were encountered, although there was a poorly defined strip of dark brown loamy-clay about 1m wide and 0.5m long along the east side of the stripped area. Without excavation this was difficult to interpret but it may have been the product of there having been a dense patch of deeply-rooted plants in this area.



**Photograph 1** Stripped area – looking northwest

#### 6 Finds

There were no finds.

## 7 Discussion

While the stripped area partially lay within the footprints of two now-demolished farm buildings, no significant archaeological remains were encountered. It is likely that rather than being supported by substantial foundations, these two buildings were instead constructed on brick plinths which were presumably removed during their demolition.

## 8 Acknowledgements

CAT thanks Nick Bridger for commissioning and funding the work. The project was managed by C Lister, fieldwork was carried out by B Holloway. Figures are by C Lister, B Holloway and S Carter. The project was monitored for ECCPS by Richard Havis.

#### 9 References

Note: all CAT reports, except for DBAs, are available online in PDF format at  $\underline{\text{http://cat.essex.ac.uk}}$ 

Brown, N & Glazebrook, J	2000	Research and Archaeology: A Framework for the Eastern Counties 2. Research agenda and strategy. East Anglian Archaeology Occasional Paper 8 (EAA 8)
CAT	2019	Health & Safety Policy
CIfA	2014a	Standard and Guidance for archaeological evaluation
CIfA	2014b	Standard and guidance for the collection, documentation, conservation and research of archaeological materials
ECCPS	2019	Brief for archaeological monitoring and excavation at Little Jenkins, Great Hallingbury, by Richard Havis
Gurney, D	2003	Standards for field archaeology in the East of England. East Anglian Archaeology Occasional Papers 14 (EAA 14)
Historic England (HE)	2015	Management of Research Projects in the Historic Environment (MoRPHE)
Historic England (HE)	2018	The Role of the Human Osteologist in an Archaeological Fieldwork Project, by S Mays, M Brickley & J Sidell
Medlycott, M	2011	Research and archaeology revisited: A revised framework for the East of England. East Anglian Archaeology Occasional Papers 24

(EAA 24)

MHCLG 2019 National Planning Policy Framework. Ministry of Housing,

Communities and Local Government

### 10 Abbreviations and glossary

CAT Colchester Archaeological Trust
ClfA Chartered Institute for Archaeologists

clinker the stony residue from burnt coal or from a furnace

context a single unit of excavation, which is often referred to numerically, and can be

any feature, layer or find.

ECC Essex County Council

ECCHEA Essex County Council Historic Environment Advisor

ECCPS Essex County Council Place Services EHER Essex Historic Environment Record

feature (F) an identifiable thing like a pit, a wall, a drain: can contain 'contexts'

layer (L) distinct or distinguishable deposit (layer) of material

medieval period from AD 1066 to *c* 1500 modern period from *c* AD 1800 to the present

natural geological deposit undisturbed by human activity

NGR National Grid Reference

OASIS Online AccesS to the Index of Archaeological InvestigationS,

http://oasis.ac.uk/pages/wiki/Main\_

post-medieval from c AD 1500 to c 1800

section (abbreviation sx or Sx) vertical slice through feature/s or layer/s

wsi written scheme of investigation

#### 11 Contents of archive

Finds: n/a
Paper record

One A4 document wallet containing:

The report (CAT Report 1542)

Original site records (site notes, section, plan)

Photographic thumbails and log Inked sections and illustrations

Digital record

The report (CAT Report 1542)

Photographs, photographic thumbnails and log

Graphics files

#### 12 Archive deposition

The paper and digital archive is currently held by the Colchester Archaeological Trust at Roman Circus House, Roman Circus Walk, Colchester, Essex CO2 7GZ, but will be permanently deposited with Saffron Walden Museum under accession code SAFWM: 2020.33

© Colchester Archaeological Trust 2020

## **Distribution list:**

Nick Bridger ECC Place Services Historic Environment Advisor Essex Historic Environment Record, Essex County Council



## **Colchester Archaeological Trust**

Roman Circus House, Roman Circus Walk, Colchester, Essex, CO<sub>2</sub> 7GZ

tel.: 01206 501785 email: eh2@catuk.org

Checked by: Philip Crummy Date: 21.04.2020

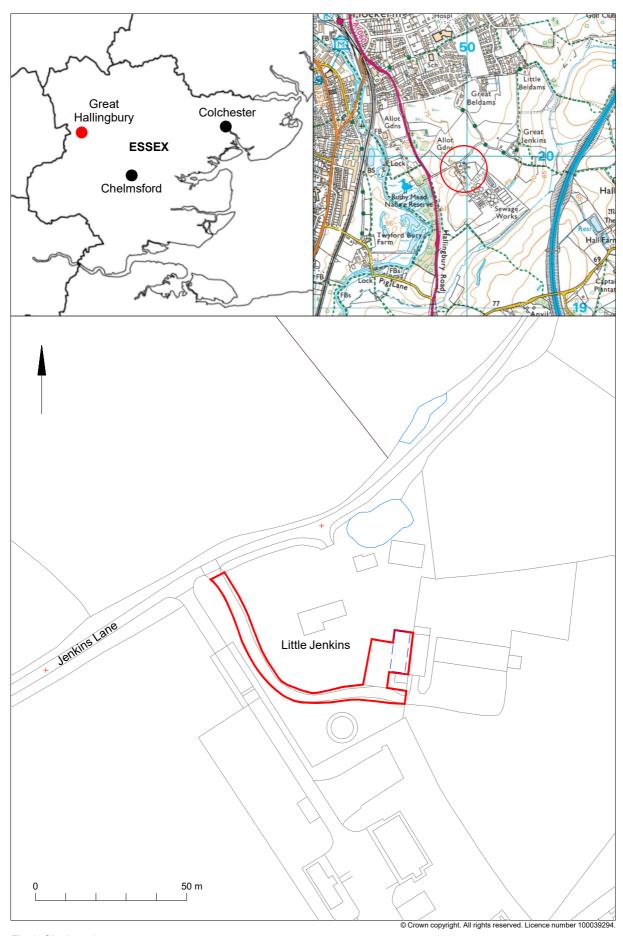


Fig 1 Site location.

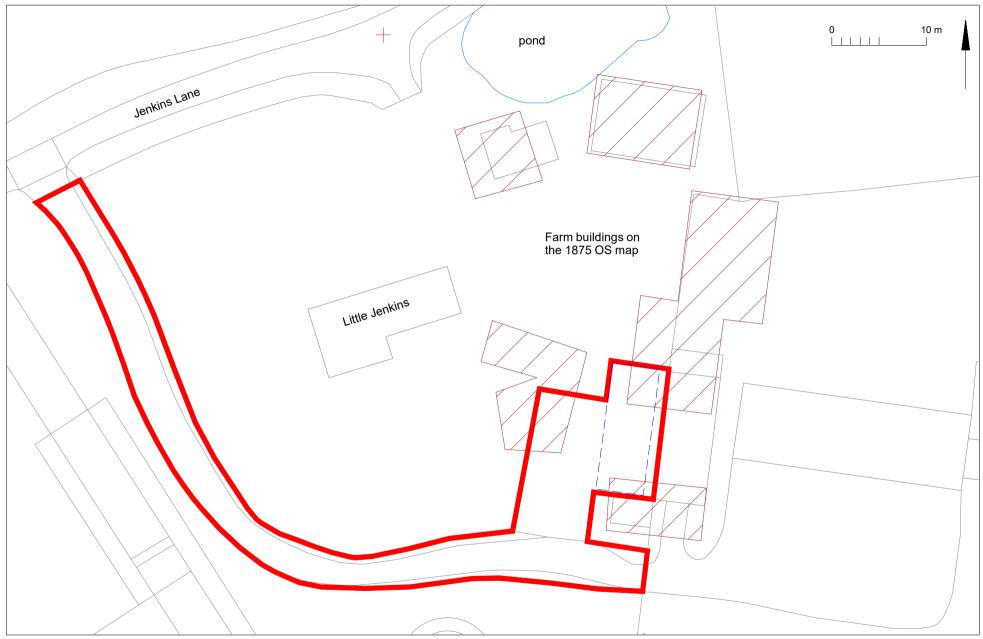


Fig 2 Site location shown in relation to the proposed development (dashed blue) and the farm buildings shown on the 1875 OS map (hachured brown)

© Crown copyright. All rights reserved. Licence number 100039294.

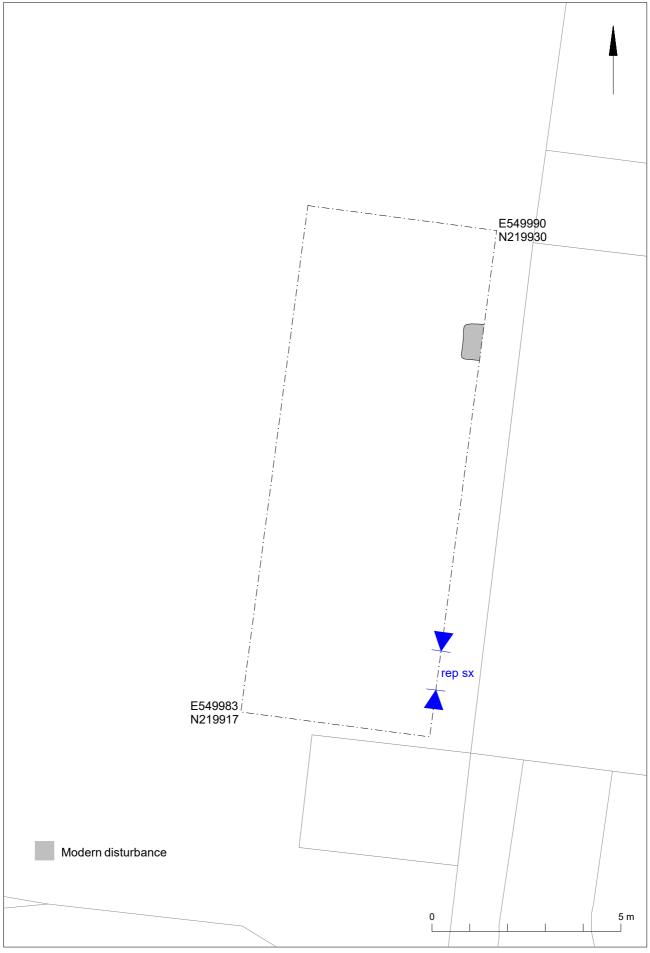


Fig 3 Monitoring results.

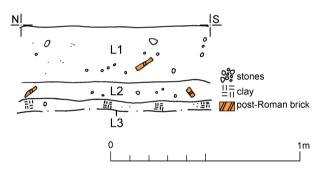


Fig 4 Representative section.

# **OASIS DATA COLLECTION FORM: England**

List of Projects | Manage Projects | Search Projects | New project | Change your details | HER coverage | Change country | Log out

#### **Printable version**

OASIS ID: colchest3-386355

#### **Project details**

Project name Archaeological monitoring at Little Jenkins, Jenkins Lane, Great Hallingbury, Essex,

CM22 7QL

Short description of

the project

Archaeological monitoring was carried out at Little Jenkins, Jenkins Lane, Great

Hallingbury, Essex during groundworks for a two-storey showroom and storage building with offices above. In spite of being located in an archaeologically-sensitive area, no

archaeological deposits or material were encountered.

Project dates Start: 25-03-2020 End: 25-03-2020

Previous/future work No / Not known

Any associated project reference

codes

2020/02i - Contracting Unit No.

Any associated project reference

codes

UTT/18/1740/FUL - Planning Application No.

Any associated project reference

codes

SAFWM: 2020.33 - Museum accession ID

Any associated project reference

codes

LJGH20 - HER event no.

Type of project Recording project

Site status None

Current Land use Industry and Commerce 3 - Retailing

Investigation type "Watching Brief"

Prompt Planning condition

### **Project location**

Country England

Site location ESSEX UTTLESFORD GREAT HALLINGBURY Little Jenkins, Jenkins Lane

Postcode CM22 7QL Study area 0.06 Hectares

Site coordinates TL 49988 19924 51.857249913361 0.178219020861 51 51 26 N 000 10 41 E Point

1 of 3 21/04/2020, 15:11

#### **Project creators**

Name of Organisation Colchester Archaeological Trust

Project brief originator HEM Team Officer, ECC

Project design

originator

Laura Pooley

Project

Chris Lister

director/manager

Project supervisor Ben Holloway

Type of

Landowner

sponsor/funding body

#### **Project archives**

Physical Archive

Exists?

Digital Archive ID

No

Digital Archive

Saffron Walden Museum

recipient

ecipient

SAFWM: 2020.33

Digital Media

"Text","Images raster / digital photography"

available

Paper Archive

recipient

Saffron Walden Museum

Paper Archive ID SAFWM: 2020.33

Paper Media

available

"Notebook - Excavation', 'Research', 'General Notes", "Photograph", "Report", "Section"

# Project bibliography

\_ . . . . .

Grey literature (unpublished document/manuscript)

Publication type

Title Archaeological monitoring at Little Jenkins, Jenkins Lane, Great Hallingbury, Essex,

CM22 7QL: March 2020

Author(s)/Editor(s) Hicks, E.

Other bibliographic

details

CAT Report 1542

Date 2020

Issuer or publisher Colchester Archaeological Trust

Place of issue or

publication

Colchester

Description A4 loose-leaf brass-stapled

URL http://cat.essex.ac.uk

Entered by Dr Elliott Hicks (eh2@catuk.org)

Entered on 21 April 2020

2 of 3 21/04/2020, 15:11

# **OASIS:**

Please e-mail Historic England for OASIS help and advice © ADS 1996-2012 Created by Jo Gilham and Jen Mitcham, email Last modified Wednesday 9 May 2012 Cite only: http://www.oasis.ac.uk/form/print.cfm?id=392370 for this page

Cookies Privacy Policy

3 of 3