Archaeological excavation on land north of 35-40 Hanover Place, Abbey Lane, Saffron Walden, Essex, CB10 1DG

May 2021



by Laura Pooley with contributions by Dr Matthew Loughton and Alec Wade figures by Emma Holloway, Chris Lister and Laura Pooley

fieldwork by Nigel Rayner with Harvey Furniss, Nicholas Pryke and Adam Ronn

on behalf of Audley End Estate

NGR: TL 5340 3835 (centre) Planning ref.: UTT/17/3540/FUL CAT project ref.: 21/05c ECC code: HPSW21 Saffron Walden Museum accession code: SAFWM: 2021.26 OASIS ref.: colchest3-421535



Colchester Archaeological Trust Roman Circus House, Roman Circus Walk, Colchester, Essex, CO2 7GZ

tel.: 01206 501785 email: <u>lp@catuk.org</u>

CAT Report 1684 July 2021

Contents

1	Summary	1	
2	Introduction	1	
3	Archaeological background	1	
4	Aims	2	
5	Results	2	
6	Finds	4	
7	Discussion	9	
8	Acknowledgements	11	
9	References	11	
10	Abbreviations and glossary	12	
11	Contents of archive	12	
12	Archive deposition 1		
App	endix 1 Context list	14	
App	ppendix 2 Pottery list		
App	pendix 3 CBM list	16	
Арр	pendix 4 Animal bone	17	

Figures

after p17

OASIS summary sheet

List of photographs, tables, maps and figures

Cover: working shot

ph 1 Slot through F7, looking southeastph 2 Ditch or infill layer F5, looking northwest	3 4
Details on the main types of ceramics	4
Quantities of pottery and CBM by features and layers	5
Post-Roman pottery fabrics recorded	5
Details on the post-Roman pottery	5
Quantities of post-Roman pottery by features and layers	6
Building material by period and type	6
Quantities of building material by features and layers	6
Approximate dates for the individual features and layers	7
Miscellaneous finds listed by context	7
Animal bone by context, parts of skeleton always counted or POSAC	8
Chapman and André, 1777, site indicated by a blue arrow 1896 OS map, site indicated by a blue arrow 1919 OS map, site indicated by a blue arrow	9 10 10
'	 Ditch or infill layer F5, looking northwest Details on the main types of ceramics Quantities of pottery and CBM by features and layers Post-Roman pottery fabrics recorded Details on the post-Roman pottery Quantities of post-Roman pottery by features and layers Building material by period and type Quantities of building material by features and layers Approximate dates for the individual features and layers Miscellaneous finds listed by context Animal bone by context, parts of skeleton always counted or POSAC Chapman and André, 1777, site indicated by a blue arrow 1896 OS map, site indicated by a blue arrow

- Fig 1 Site location
 Fig 2 Detail of excavation area in relation to 2001 evaluation results
 Fig 3 Results
 Fig 4 Feature and representative sections

1 Summary

An archaeological excavation was carried out on land north of 35-40 Hanover Place, Abbey Lane, Saffron Walden, Essex in advance of groundworks for the construction of a new dwelling. Located between the Audley End Estate and a small stream, archaeological evaluation on the site in 2001 had previously revealed one side of a large post-medieval ditch along with three postholes, two pits and two gullies/ditches which produced material of 17th/18th century date.

One of the aims of the current project was to excavate a complete section across the width of the large post-medieval ditch identified in 2001. Excavation at the site has, however, proved that the ditch is in fact a series of infill layers, c 2m thick, dating from the late 17th to the 18th centuries. To the west of the projected edge of these infill layers was another possible ditch feature, however this feature could potentially also be a soil layer within the infill.

Modern pits, postholes and service trenches were the only other features present on the site.

2 Introduction (Fig 1)

This is the report for an archaeological excavation on land north of 35-40 Hanover Place, Abbey Lane, Saffron Walden, Essex which was carried out from the 25th to 28th May 2021. The work was commissioned by Tom White of the Audley End Estate in advance of the construction of a new dwelling, and was undertaken by Colchester Archaeological Trust (CAT).

In response to consultation with Essex County Council Place Services (ECCPS), Historic Environment Advisor Katie Lee-Smith advised that in order to establish the archaeological implications of this application, the applicant should be required to commission a scheme of archaeological investigation in accordance with the *National Planning Policy Framework* (MHCLG 2019).

All archaeological work was carried out in accordance with a *Brief for archaeological excavation*, detailing the required archaeological work, written by Katie Lee-Smith (ECCPS 2021), and a written scheme of investigation (WSI) prepared by CAT in response to the brief and agreed with ECCPS (CAT 2021).

In addition to the brief and WSI, all fieldwork and reporting was done in accordance with *Management of Research Projects in the Historic Environment (MoRPHE)* (Historic England 2016), and with *Standards for field archaeology in the East of England* (EAA **14** and **24**). This report mirrors standards and practices contained in the Institute for Archaeologists' *Standard and guidance for archaeological excavation* (CIfA 2014a), and *Standard and guidance for the collection, documentation, conservation and research of archaeological materials* (CIfA 2014b).

3 Archaeological background

The following archaeological background is based on publications by Petchy (1982) and Vaughan (2001), and on the Essex Historic Environment Records (EHER 408, 418-423) held at Essex County Council, County Hall, Chelmsford, Essex (accessed via Heritage Gateway, <u>http://www.heritagegateway.org.uk</u>).

The EHER shows that the proposed development lies in an archaeologically sensitive area on the western side of the historic town of Saffron Walden (EHER 408).

Excavations off Abbey Lane in 1876 revealed a cemetery largely dating from the late Saxon period along with extensive evidence of domestic occupation (EHER 418). It is therefore likely that one of the centres of pre-urban settlement in Walden was in the Abbey Lane area with other centres at Brook Walden (now Audley End) and Little Walden. The centre at Abbey Lane would have declined after the new town was established around the church in the castle bailey to the north-east (EHER 418; Vaughan 2001).

In 1976/7 excavations took place to the north of Abbey Lane (south of the development site) in advance of the Hanover Place development (EHER 418, 419, 421; Petchy 1982; Vaughan 2001). Settlement activity dated to the 10th-12th centuries included a series of enclosure boundaries and postholes. The earliest feature, a boundary ditch, was superseded after silting by a series of palisade trenches. There was little direct evidence of structures, although cob (mud brick) was found in the upper fills of the boundary ditch. The Saxo-Norman features probably represent the boundary of a toft within the village, first demarcated by a ditch then by a series of fences.

Cutting across the Saxo-Norman pattern of palisade trenches was a shallow ditch or palisade trench interpreted as a phase of re-enclosure after the abandonment of domestic occupation in favour of the new town around de Mandevilles' castle (EHER 423; Petchy 1982; Vaughan 2001). In turn a large north-south aligned ditch cut this feature. This latter ditch was similar in size and fill to the Battle Ditches section excavated in 1959, with which it is parallel. It has been variously interpreted as an agricultural field boundary, or as the eastern boundary of Abbey Park which was laid out with the early 13th century 'magnum fossatum' (Battle Ditches) which it closely resembles (*ibid*).

Post-mediaeval features from the 1976/7 excavations comprised three successive ditches (one a roadside ditch along Abbey Lane), rubbish pits, a brick built drain and flint-filled soakaway of the mid 19th century (EHER 424). Alongside the medieval and post-medieval remains prehistoric activity was also identified primarily in the form of struck flints characteristic of the Mesolithic to late Neolithic (EHER 425-7). Early Iron Age pottery (EHER 420) along with Roman pottery and ceramic building material (EHER 422) was also recorded.

In 2001 five evaluation trenches were excavated on the development site (Vaughan 2001) (see Fig 2). The main feature was a large ditch aligned NNW/SSE in Trenches 1, 2, 4 and 5, which was at least 8m wide (only one side was identified) and 2.2m deep. The backfill contained artefacts ranging in date from the 15th/16th century to the mid 19th century, with the lowest fills possibly representing collapsed bank material. The ditch was on a similar alignment to the 13th-century 'magnum fossatum' to the south, but was of a different character and did not contain any comparable medieval material. The ditch is not indicated on any of the town maps, and its purpose and origin remain unclear.

Other post-medieval features excavated in 2001 included three postholes, two pits and two gullies/ditches which produced material of 17th/18th century date. An undated ditch aligned NNW/SSE was also present. No features pre-dating the post-medieval period were identified during the evaluation with an overburden of mixed topsoil and building rubble (from the 1970s development to the south) overlying the natural clay. It was concluded that although the site clearly lies in the vicinity of Saxo-Norman settlement (see above), the lack of subsoil and earlier features were probably the result of truncation and disturbance in the post-medieval period.

4 Aims

Archaeological excavation was carried out on the site to record any archaeological remains due to be destroyed by the proposed development, and specifically to excavate a full section across the large ditch identified in 2001.

5 Results (Figs 3-4)

An area measuring 180 square metres was stripped by a mechanical excavator through layers of modern topsoil (L1, c 0.35-0.5), occasionally modern rubble in-fill (L2, c 0.1-0.15m thick) and buried topsoil (L3, c 0.2m thick) into a thick layer of cover loam (L4). Natural clay (L5) was only identified at the very base of F7 at a depth of *c* 2.85m below current ground level. Layers L1 and L2 probably date to the late 1970s and the construction of Hanover Place to the south.

In 2001 the archaeological evaluation revealed what was interpreted as a large ditch aligned NNW/SSE that was at least 8m wide and 2.2m deep, and one of the aims of this current project

was to excavate a complete section across that ditch. A large slot, over 10.6m long and 3m wide was, with the approval of the ECCHEA, excavated partially by machine and by hand. Recorded as F7, it was sealed by L3 and seemingly cut into L4, but the fill of the feature was highly irregular with varied deposits and no clear edges on either side (see Fig 4). The upper fills consisted of yellow/brown slightly clayey-silt, the mid fills of light to mid grey silts and grit, with the mid to lower fills of wet water-logged deposits interspersed with lenses of silt, grit and gravel with water-worn pebbles throughout. Natural clay was identified in the base of this feature at a depth of 2m (c 46.12m AOD, 2.85m below current ground level).

Finds were recovered from six different depths through the slot: finds numbers 3-4 came from the upper fills; 5-6 the mid fills; and 7-8 lower fills. An undated piece of iron sheet came from the lowest fill (finds no.8), but from above it (finds no. 7) were fragments of post-medieval vessel glass and clay tobacco pipe stems. One of the stems had the initial mark W on the right side of the foot. Unfortunately the initial mark on the left side of the foot had been damaged, but maker's marks of this type were not used until c 1670s becoming common by 1700 (Higgins 2017, section 5.4). Dating evidence from the mid fills (finds nos. 5-6) were largely confined to pottery sherds of Fabric 40 dating from the c 1500 to 19th/20th century but did include sherds dating from the 17th to the 18th century, as well as one sherd of 19th/20th century date. Finds from the upper fills (finds no.3-4) appear to date to the 18th to 20th century with some earlier material mixed amongst it. Dating evidence would therefore suggest that the soils largely date from the late 17th/18th century, with some infill still occurring in the 19th/20th century.

Excavation has therefore proved that this feature is not a ditch, but appears to be a succession of post-medieval/modern infill layers which considerably built-up ground level over this part of the site.



Photograph 1 Slot through F7, looking southeast

Possible ditch F5 was located immediately to the west of F7 and was aligned NNW to SSE. Measuring 2.32m wide and 1.05m deep, it had a V-shaped profile and single silty-clay fill, and had been cut into L4. Producing only fragments of peg-tile along with snail and oyster shell, it appears to be the same ditch identified in FAU trench 4 of the 2001 evaluation (Vaughan 2001).

Interestingly, the feature was not present to the south of the excavation area and neither was it located in FAU trench 3, suggesting that if a ditch it either terminates close to the excavated section or curves sharply to the west. It is though, perhaps more likely that this feature is simply a deposit of material within L4, and that both F5 and L4 are infill layers too. Indicating that this infill material likely covers much, if not all, of the excavation area.



Photograph 2 Ditch or infill layer F5, looking northwest

Undated postholes F2 and F3 were sealed by L3 and cut into the backfill of F5, they are presumably of relatively modern date.

Two modern service trenches (F1 and F4) were sealed by L2 and are probably associated with the 1970s development. Two modern pits cut into the top of F7 were unexcavated.

6 Finds

6.1 Ceramic finds

by Dr Matthew Loughton

The excavation uncovered 81 sherds of pottery and ceramic building material (henceforth CBM) with a combined weight of 7.9kg and 0.90 vessels according to the rim EVE (Table 1). The mean sherd weight is high at 98g.

Ceramic material	No.	Weight (g)	MSW (g)	Rim EVE
Pottery	42	1,300	31	0.90
СВМ	39	6,598	169	-
All	81	7,898	98	0.90

Table 1 Details on the main types of ceramics

This material was recovered from two features and one layer although most of this material came from F7 (Table 2).

Context	Description	No.	Weight (g)	MSW (g)
F5	Ditch	4	253	63
F7	Land infill	62	6,351	102
L3	Topsoil/Subsoil	15	1,114	74
	Total	81	7,898	98

Table 2 Quantities of pottery and CBM by features and layers

Post-Roman pottery

Post-Roman pottery was recorded according to the fabric groups from *CAR* **7** (Cotter 2000) while the number of vessels was determined by rim EVE (estimated vessel equivalent) (Table 3). The assemblage consists of 42 sherds with a weight of 1,300g and 0.90 vessels (Table 4) which was recovered from two features and one layer although most of this material came from F7 (Table 5).

There is a variety of post-medieval and modern pottery (Table 4), although sherds of postmedieval red earthenwares (fabric F40) account for the bulk of this material and included a dish (EVE: 0.09), large bowls or pancheons (EVE: 0.10), a small-medium handled bowl (EVE 0.09) and a large storage jar (EVE: 0.07). Other notable sherds included a Metropolitan slipware dish (fabric F40A) with trailed white slip decoration dating to the 17th-18th century, and a Staffordshire-type slipware press-moulded dish with combed slip decoration (EVE: 0.08) dating to 1650-1800. There was also a small quantity of 19th-20th century Staffordshire-type white earthenwares (fabric F48D) including a bowl (EVE: 0.10).

Medieval pottery is quasi-absent except for three sherds of Colchester-type ware (fabric F21) from a Cheam copy jug (EVE: 0.29). Finally, a possible sherd of Anglo-Saxon handmade brickearth pottery (fabric F97) came from the top soil/sub soil L3.

Fabric code	Fabric description	Fabric date range guide
F21	Colchester-type ware	c 1200-1550
F40	Post-medieval red earthenwares	c 1500-19th/20th century
F40A	Metropolitan slipware	17th-18th century
F42	Border ware	16th-17th century
F45E	Cologne stoneware	16th-17th century
F45M	Modern English stoneware	19th-20th century
F46	Netherlands, Anglo-Netherlands and English tin-glazed earthenwares	Mid-16th-18th century
F48D	Staffordshire-type white earthenwares	19th-20th century
F50	Staffordshire-type slipware	1650-1800
F51A	Late slipped kitchenware	19th-20th century
F97	Saxon 'brickearth fabrics'	5th-7th century

 Table 3 Post-Roman pottery fabrics recorded.

Fabric Group	Fabric description	No.	Weight (g)	MSW (g)	EVE
F21	Colchester-type ware	3	138	46	0.29
F40	Post-medieval red earthenwares	24	733	31	0.35

	Total	42	1,300	31	0.90
F97	Saxon 'brickearth fabrics'	1	11	11	0.00
F51A	Late slipped kitchenware	1	16	16	0.00
F50	Staffordshire-type slipware	2	23	12	0.08
F48D	Staffordshire-type white earthenwares	3	11	4	0.10
F46	Netherlands, Anglo-Netherlands and English tin- glazed earthenwares	1	40	40	0.00
F45M	Modern English stoneware	1	42	42	0.00
F45E	Cologne stoneware	1	12	12	0.00
F42	Border ware	3	212	71	0.08
F40A	Metropolitan slipware	2	62	31	0.00

Table 4 Details on the post-Roman pottery

Context	Description	No.	Weight (g)	MSW (g)	EVE
F7	Infill	40	1,287	32	0.90
L3	Top soil/Sub soil	2	13	7	0.00
	Total	42	1,300	31	0.90

 Table 5 Quantities of post-Roman pottery by features and layers

Ceramic building material (CBM)

CBM consist of 39 sherds with a weight of just under 6.6kg (Table 6) and most of this material was recovered from the infill F7 and from topsoil/subsoil L3 (Table 7). Most of the ceramic building material (CBM) consists of un-frogged brick fragments dating to the 18th-19th century and sherds of medieval/post-medieval peg-tile (Table 6). One piece of Roman imbrex with a weight of 202g was also recovered from F7. The only identifiable and dateable CBM from ditch F5 was two sherds of medieval/post-medieval peg-tile with a weight of 243g.

CBM type	No.	Weight (g)	MSW (g)
Imbrex	1	202	202
Peg-tile	15	1,096	73
Brick	21	5,290	252
	1	4	4
	1	6	6
Total	39	6,598	169
	Imbrex Peg-tile Brick	Imbrex1Peg-tile15Brick2111	Imbrex 1 202 Peg-tile 15 1,096 Brick 21 5,290 Imbrex 1 4 Imbrex 1 6

Table 6 Building material by period and type

Context	Description	No.	Weight (g)	MSW (g)
F5	Ditch	4	253	63
F7	Infill	22	5,244	238
L3	Topsoil/subsoil	13	1,101	85
	Total	39	6,598	169

Table 7 Quantities of building material by features and layers

Conclusion

Table 8 summarizes the dating evidence for the features and layers which produced dateable ceramic finds. Infill F7 contains a large quantity of post-medieval pottery with 19th-20th century material from the upper layers. Ditch F5 can only be dated to the medieval/post-medieval period.

Context	Post-Roman	СВМ	Overall date approx.
F5	-	РТ	Medieval/post-medieval
F7	F21 (cheam copy jug), F40 (chafing dish?, dish, large bowl/pancheon, large storage jar, small- medium handled bowl), F40A (dish), F42 (large bowl/pancheon), F45E, F45M, F46, F48D (bowl), F50 (press-moulded dish), F51A	RI, PT, BR UN- FROGGED	Post-medieval to 19th-20th century
L3	F97, F48D	PT, BR	19th-20th century

Table 8 Approximate dates for the individual features and layers

6.2 Miscellaneous finds

by Laura Pooley

Miscellaneous finds from the site included an undated iron sheet, fragments of post-medieval glass and clay tobacco pipe stem, and pieces of both oyster and snail shell which came from contexts F5 and F7. The only item which could be closely-dated was a fragment of clay pipe stem which included an initial mark on one side of the foot (the other side was damaged). Initial marks of this type were not used until around the 1670s and were very common by 1700 (Higgins 2017, section 5.4).

Context	Finds no.	Description		
F5	1	Snail shell: Five complete and almost complete, 29.8g. Oyster shell: Fragment, 7.1g		
F7	3	ilass: Neck and mouth (with strip rim) of a post-medieval wine bottle, olive green and overed in thick iridescence, 141.7g. Ilay tobacco pipe: Two fragments of stem, 10.0g, post-medieval. Inyster shell: Two fragments, 12.6g.		
F7	4	Oyster shell: Fragment, 6.2g		
F7	7	Glass: Five fragments of post-medieval wine bottle, including a neck/mouth (with strip rim) and parts of a push-up base, olive green and covered in thick iridescence, 285.0g; five fragments of window glass, pale green and covered in thick iridescence, 26g. Clay tobacco pipe: Six fragments of stem, one of which has a W in raised relief on the right side of the foot (the left side has been damaged), 35.6g. Generally of post-medieval date, initial marks were not used until around the 1670s and were very common by 1700. Oyster shell: Fragments, 15.7g.		
F7	8	Iron sheet: Two joining fragments of iron sheet, highly corroded and covered in small grits, impossible to determine original or broken edges, 114.7mm long, 59.3mm wide (max.), 7.1mm thick, 68g.		

 Table 9
 Miscellaneous finds listed by context

6.4 Animal bone

by Alec Wade

Summary

The excavation produced a small assemblage of 42 pieces of animal bone from three contexts, F5, F7 and L3. The material was all hand collected and ranged in condition from poor to fair.

Three species were identified in the assemblage – cattle, sheep or goat (no distinction being possible due to a lack of diagnostic features) and horse.

Methodology

The assemblage was recorded using a system based upon the rapid method devised by S.J.M. Davis (*Ancient Monuments Laboratory Report 19/92*). Briefly, all the bone and teeth fragments are examined but only a restricted suite of skeletal parts are recorded as a matter of course – these being chosen because they are relatively easy to identify and represent most regions of the mammalian body (head, girdles, limbs, and feet). When these parts are present in sufficient numbers, they can provide the maximum useful information regarding sex, age, butchery practice and metrical data. These skeletal parts are referred to here as the **parts of skeleton always counted** or POSAC for short.

The remaining pieces of bone are referred to as **non-countable specimens** (NCS) and consist largely of undiagnostic fragments. Beyond a basic level of quantification (see **non-countable specimens** table in appendix) these are generally of no further interest unless these are found to offer the only evidence for the presence of a species otherwise not represented amongst the POSACs.

The 'minimum number of individuals' value (MNI) is calculated from the most numerous skeletal and dental parts with reference to the epiphysial fusion state of any joints *etc*. It is calculated from the aggregate totals derived from each main site period or phase and is presented here as a further means of gauging the relative numerical value of a species within the recovered material.

Where possible, tooth wear-stage is recorded for sheep/goat, pig and cow mandibles with present dentition. These are assigned to the eruption and wear-stages of Grant (1982). Only one sheep/goat mandible was complete enough for a full **mandible wear stage** (M.W.S) calculation and a single cattle metatarsal for measurement (both pieces from F7). The recorded data is presented in tabular form in the appendix of this report.

Results

Eleven POSACs were identified amongst the assemblage, all recovered from F5 and F7. The most numerous species was cattle (6 POSACs), followed by sheep or goat (3) and horse (2). Dog gnawing was noted on several pieces indicating a level of residuality within the finds from the contexts. Three POSACs had either chop marks or had been deliberately broken and further evidence of butchery was noted amongst the NCS material.

Context	Finds no.	Taxon	Skeletal part	Skeletal part completeness (%)	Notes
F5	1	Ovis/Capra (sheep/goat)	Scapula – Coracoid	55	Dog gnawed
F7	3	Equus caballus (horse)	Tibia (distal) F	35	Single chop mark
F7	5	Bos taurus (domestic cattle)	Mandible	40	Dog gnawed
F7	5	Ovis/Capra (sheep/goat)	Mandible	80	-
F7	5	Bos taurus (domestic cattle)	Metatarsal (distal) metaphysis U	95	Dog gnawed
F7	6	Bos taurus (domestic cattle)	Metatarsal (distal) F	20	Split or broken deliberately
F7	6	Bos taurus (domestic cattle)	Metatarsal (distal) F	30	Split or broken deliberately
F7	7	Bos taurus (domestic cattle)	Mandible	30	-
F7	7	Bos taurus	Metatarsal (distal) F	100	GL 197mm

		(domestic cattle)			
F7	7	Ovis/Capra (sheep/goat)	Radius (distal) metaphysis U	40	-
F7	7	Equus caballus (horse)	Tibia (distal) F	95	GL 355mm

Table 10 Animal bone by context, parts of skeleton always counted or POSAC

The MNI calculation for the assemblage is two cattle and one each for sheep/goat and horse.

Conclusion

The hand collection of material will have favoured the more robust bones of the larger species and cause the smaller species to be under-represented in the assemblage. The assemblage represents an unremarkable collection of post-medieval butchery waste including bone from the main domestic species of cattle, and sheep or goat. Most of the material was recovered from infill F7 where it was likely to have been dumped waste.

7 Discussion

Excavation on land north of Hanover Place, Saffron Walden has proved that the feature initially identified as a ditch in the 2001 evaluation is actually a series of infill layers, approximately 2m deep, which were laid down in the post-medieval period no earlier than the late 17th century. Given the evidence, it would also seem likely that both F5 and L4 are layers either within infill F7 or very similar to it, and that this infill is present across the excavation area. The infill layers appear to have effectively raised ground level between the boundary of the Audley End Estate to the west and what is now a small stream to the east.



Map 1 Chapman and André, 1777, site indicated by a blue arrow

The interpretation of these infill layers requires some thought. It was originally postulated that the stream bed to the east of the site was originally much wider, incorporating much of the site which was then raised in the post-medieval period. The subsequent infill could have: 1) been a deliberate act to reclaim useable land between the Audley End estate and the stream; 2) laid to mitigate a flood risk; or 3) occurred gradually over time as a result of natural silting and waste being dumped onto the site from the nearby town. The Chapman and André map of 1777 (Map 1) certainly shows a narrow stream, but it may have been wider earlier in the post-medieval period. If not a wider stream bed, the relatively flat base of the slot through F7, may indicate that the site was quarried for sand and gravel extraction which ceased when natural clay layers

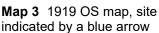
were reached. The subsequent infill could again have been a deliberate act to raise ground level/backfill the site after quarrying or a more gradual process.

The irregular layers of infill appear to show that the deposits had been churned up, perhaps by periods of high water and flooding, and the occurrence of a single piece of 19th/20th century pottery in the mid fill of these layers is probably intrusive. Dating evidence therefore suggests that the mid to lower infill layers of F7 likely date from the late 17th to the 18th century. The upper layers in contrast date from the 19th/20th century and comparison of the 1896 (Map 2) and 1919 (Map 3) OS maps may help explain this. The maps show that between these two dates the stream was redirected further to the southwest due to the expansion of the sewage works to the north, and material associated with these groundworks was likely deposited on the site at the time.





Map 2 1896 OS map, site indicated by a blue arrow



We know from excavations in the 1970s in advance of the Hanover Place development, *c* 115m to the south of the development site, that evidence of medieval settlement activity was discovered (Petchy 1982). No medieval activity was recorded during the current excavation. However, as approximately 2m of post-medieval soils cover the site, any medieval activity on the development site is either sealed underneath this material or has been truncated by quarrying activities.

8 Acknowledgements

CAT thanks Audley End Estate for commissioning and funding the work. The project was managed by C Lister & A Wightman, fieldwork was carried out by N Rayner with H Furniss, N Pryke and A Ronn. Figures are by L Pooley and E Holloway. The project was monitored for ECCPS by Katie Lee-Smith.

9 References

Note: all CAT reports, except for DBAs, are available online in PDF format at http://cat.essex.ac.uk

Baker, P & Worley, F	2019	Animal bones and archaeology: recovery to archive. Swindon: Historic England.
Binford, L R	1981	Bones: ancient men and modern myths. New York: Academic Press.
Brown, N & Glazenbrook, J	2000	Research and Archaeology: a frame work for the Eastern Counties 2 Research agenda and strategy, East Anglian Archaeological occasional
Giazenbrook, J		papers 8 (EAA 8)
CAR 7	2000	Colchester Archaeological Report 7: Post-Roman pottery from
0/11/1	2000	excavations in Colchester, 1971-85, by J P Cotter. Colchester:
		Colchester Archaeological Trust Ltd.
CAT	2021	Health & Safety Policy
ClfA	2014a	Standard and Guidance for archaeological excavation. Updated October 2020
ClfA	2014b	Standard and guidance for the collection, documentation, conservation
		and research of archaeological materials. Updated October 2020
ClfA	2014c	Code of Conduct. Rev. October 2019
Cohen, A &	1996	A manual for the identification of bird bones from archaeological sites.
Serjeantson, D	2000	Revised edition. London: Archetype Publications.
Cotter, J P	2000	Colchester Archaeological Report 7: Post-Roman pottery from excavations in Colchester, 1971-85. Colchester: Colchester
		Archaeological Trust Ltd.
Davis, S J M	1992	A rapid method for recording information about mammal bones from
	1332	archaeological sites. Ancient Monuments Laboratory Report 19/92.
		London: English Heritage.
Driesch von den,	1976	A guide to the measurement of animal bones from archaeological sites.
A		Peabody Museum Bulletin 1. Massachusetts: Harvard University
Grant, A	1982	The use of tooth wear as a guide to the age of domestic ungulates', in
		Wilson, B, Grigson, C & Payne, S (eds) Ageing and sexing animal bones
		from archaeological sites. Oxford: BAR British series 109 , 91-108.
Gurney, D	2003	Standards for field archaeology in the East of England. East Anglian
		Archaeology Occasional Papers 14 (EAA 14)
Higgins, D	2017	Guidelines for the Recovery and Processing of Clay Tobacco Pipes from
		Archaeological Projects. National Pipe Archive, University of Liverpool &
Lilloon S	2016	Historic England
Hillson, S	2010	Mammal bones and teeth: an introductory guide to methods of identification. Abingdon: Routledge.
Historic England	2015	Management of Research Projects in the Historic Environment
	2010	(MoRPHE)
Medlycott, M	2011	Research and archaeology revisited: A revised framework for the East of
		England. East Anglian Archaeology Occasional Papers 24 (EAA 24)
MHCLG	2019	National Planning Policy Framework. Ministry of Housing, Communities
		and Local Government.
Payne, S	1987	'Reference codes for wear-stages in the mandibular cheek teeth of sheep
		and goats', in Journal of Archaeological Science 14, 609-614.
Petchy, M R	1982	'Section 5 Excavations in Abbey Lane', in Bassett, S R Saffron Walden:
		excavations and research 1972-80. CBA Research Report

		45/Chelmsford Archaeological Report 2, 87-94.
Schmid, E	1972	Atlas of animal bones: for pre-historians, archaeologists and quaternary
		geologists. London: Elsevier Publishing Company.
Vaughan, T	2001	Hanover Place, Abbey Lane, Saffron Walden, Essex. Archaeological
		Evaluation. Essex County Council Field Archaeology Unit, FAU project
		number 839.

10 Abbreviations and glossary

Anglo-Saxon	period from <i>c</i> 500 – 1066
CAT	Colchester Archaeological Trust
CIfA	Chartered Institute for Archaeologists
context	a single unit of excavation, which is often referred to numerically, and can be
	any feature, layer or find.
ECC	Essex County Council
ECCHEA	Essex County Council Historic Environment Advisor
ECCPS	Essex County Council Place Services
EHER	Essex Historic Environment Record
feature (F)	an identifiable thing like a pit, a wall, a drain: can contain 'contexts'
layer (L)	distinct or distinguishable deposit (layer) of material
medieval	period from AD 1066 to <i>c</i> 1500
modern	period from <i>c</i> AD 1800 to the present
natural	geological deposit undisturbed by human activity
NGR	National Grid Reference
OASIS	Online AccesS to the Index of Archaeological InvestigationS,
	<u>http://oasis.ac.uk/pages/wiki/Main_</u>
post-medieval	from <i>c</i> AD 1500 to <i>c</i> 1800
Roman	the period from AD 43 to <i>c</i> AD 410
section	(abbreviation sx or Sx) vertical slice through feature/s or layer/s
wsi	written scheme of investigation

12 Contents of archive

Finds: Part of one box Paper record One A4 document wallet containing: The report (CAT Report 1684) CAT written scheme of investigation Original site record (section drawings) Inked section drawings Site digital photographic thumbnails and log Digital record The report (CAT Report 1684) CAT written scheme of investigation Site digital photographs, photographic thumbnails and log Graphics Site data Survey data

13 Archive deposition

The archive is currently held by the Colchester Archaeological Trust at Roman Circus House, Roman Circus Walk, Colchester, Essex CO2 7GZ, but will be permanently deposited with Saffron Walden Museum under accession code SAFWM: 2021.26.

© Colchester Archaeological Trust 2021

Distribution list: Tom White, Audley End Estate Historic Environment Advisor, Essex County Council Place Services Essex Historic Environment Record, Essex County Council



Colchester Archaeological Trust Roman Circus House, Roman Circus Walk, Colchester, Essex, CO2 7GZ

tel.: 01206 501785 email: <u>lp@catuk.org</u>

Checked by: Philip Crummy Date: 2.7.2021

Ap	pendix	1	Context lists	

Context	Finds no.	Context type	Soil description	Date
L1	-	Topsoil	Soft moist dark grey/brown sandy silty loam clay with charcoal flecks, oyster flecks, brick flecks, tile flecks	Modern
L2	-	Build up	Loose firm dry medium/dark grey/brown/black sandy loam with charcoal flecks, oyster flecks, brick flecks, tile flecks	Modern
L3	2	Buried topsoil	Soil description not recorded	Modern
L4	-	Cover loam or infill layer	Soil description not recorded	Undated or post-medieval
L5	-	Natural	Firm/hard wet medium orange/brown clay	Post-glacial
F1	-	Service trench	Not excavated	Modern
F2	-	Posthole	Soft dry medium grey/brown silt	Modern
F3	-	Posthole	Soft medium/dark grey/brown silt	Modern
F4	-	Service trench	Not excavated	Modern
F5	1	Ditch or infill layer	Friable dry medium/dark grey/brown silty clay with daub flecks, brick flecks and inclusions of: tile/brick 15%	Post-medieval/ modern
F6	-	Two pits	Not excavated	Modern
F7	3, 4, 5, 6, 7, 8	Infill	Upper fill – yellow brown slightly clayey silt. Mid fill – light to mid grey silts and grits. Mid to lower fill – wet waterlogged lenses of silts, grits, small gravels.	Post-medieval to modern

Appendix 2 Pottery list

		Find no.				Discard		Handle		du	Graf Pre-F	Graf Post-F Wmd		ing	g	Overifred	Kiln second	Residue	Resin Lin.	dhradad	aucu	Ë	ж air hole			Disc diam.	Polishing	Fabric Grp			E.		
Cxt	Feature type	Fine	NR	GR.	мsw	Disc	Rim	Han	Base	Stamp	Grai	Graf F Wmd	Soot	Pitting	Burn	Ove	Kiln	Resi	Resi	Abre	J.P.C.W	DOM	Mark Repair]	Hole	Disc	Disc	Poli	Fab	Typology	EVE	Dia	Comments	Date
F7	DITCH/STREAM	3	8 1	42	2 4.			0 (F45M					19th-20th
F7	DITCH/STREAM	3	3 1	12	2 1.	2 X																						F45E					16th-17th
F7	DITCH/STREAM	3	3 2		9 4.	5		1 (0 0																			F48D	BOWL	0.1	0 13	0	19th-20th
F7	DITCH/STREAM	3	8 1	74	1 7.	4		0 0	0 1																			F40	CHAFING DISH?			ORANGE GLAZE INT.	c.1500-19th/20th
F7	DITCH/STREAM	3	3	138	3 4	6		1 1	1 1																			F21	CHEAM COPY JUG	0.2	9 10	0	c.1200-1550
F7	DITCH/STREAM	3	8 1	94	1 9.	4		1 (0 0																			F42	LARGE BOWL/PANCHEON	0.0	8 30	0	16th-17th
F7	DITCH/STREAM	4	L 1	20) 2	0 X																						F40					c.1500-19th/20th
F7	DITCH/STREAM	4	L 1	11	1 1.	1		1 (0 0																			F50	PRESS-MOULDED DISH	0.0	8 16	0COMBED DEC	1650-1800
F7	DITCH/STREAM	5	5 1	4) 4	0		0 0	0 1																			F46					Mid-16th-18th
F7	DITCH/STREAM	5	5 2	62	2 3.	1																						F40A	DISH			TRAILED SLIP DED	17th-18th
F7	DITCH/STREAM	5	20	611	1 3.	1		5 1	1 4																			F40	LARGE BOWL/PANCHEON	0.0	6 25	0	c.1500-19th/20th
F7	DITCH/STREAM	5																										F40	LARGE BOWL/PANCHEON	0.0	4 52	0	c.1500-19th/20th
F7	DITCH/STREAM	5																										F40	SMALL-MED HANDLED BOWL	0.0	9 20	0	c.1500-19th/20th
F7	DITCH/STREAM	5	5																									F40	DISH	0.0	9 20	0	c.1500-19th/20th
F7	DITCH/STREAM	5	5																									F40	LARGE STORAGE JAR	0.0	7 23	0	c.1500-19th/20th
F7	DITCH/STREAM	5	5 1	16	6 1	6																						F51A					19th-20th
F7	DITCH/STREAM	5	5 1	12	2 1.	2		0 0	0 1																			F50					1650-1800
F7	DITCH/STREAM	5	; 2	118	3 5:	9		0 0	0 2																			F42				? BROWN GLAZE INT.	16th-17th
F7	DITCH/STREAM	5	; 1	15	5 1.	5 X																						F40					c.1500-19th/20th
F7	DITCH/STREAM	e	5 1	13	3 1.	3 X																						F40					c.1500-19th/20th
L3	TOP SOIL/SUB SOIL	2	1		2	2 X																						F48D					19th-20th
L3	TOP SOIL/SUB SOIL	2	2 1	11	1 1.	1																						F97				DENSE, BLACK , HM, BURNISHED, FINE SAND	ANGLO-SAXON

Appendix 3 CBM list

						τ	5		RN.									Ŀ	_				ي نړ								I. Col.			red .	80		
	F 4	ind no.		0.5		iscard	Typology	Quite dama	FL COR		i si	Ē	LCA LCA	A			ally	Graf PF	Animal	Shoe	Comb.	Roller	Circ. Vt. Rect Vt	بر ۲	НR	H SQ	2 Phs Blind		BR.	Ξ	Wall PI.	Mortar	urnt	verfi	brad lodif.	Comments	Dete
		<u>ш</u>						Sub-type		<u>> u</u>		Ē		<u> </u>	<u> </u>	<u>0 0</u>		0	<u> </u>	s v		8			_				<u> </u>		5	2	B	0	<u>∢ ≥</u>	Comments	
	DITCH	1		243		122 Y				0				+		+	+						+	+											+		MEDIEVAL-POST MEDIEVAL
F5	DITCH	1	1	6			X Baked clay			0				+		+	+						+	+											+		?
F5	DITCH	1	1	4		4 3	X Unid CBM			0	-		_	+		+	+	$\left \right $	+		+	\vdash	+	+						-					+		?
F7	DITCH/STREAM	3	1	246		246 3	X PT			0	_			-		+	-		_					+											_		MEDIEVAL-POST MEDIEVAL
F7	DITCH/STREAM	3	1	1454	1	454 X	X BR	UN-FROGGED		0				_														?	110	65						ORANGE SANDY	18th-19th
F7	DITCH/STREAM	3	1	584		584 X	K BR	UN-FROGGED		0																		?	?	60						OFF WHITE	18th-19th
F7	DITCH/STREAM	3	1	200		200 5	X BR	UN-FROGGED		0																		?	105	5 60						ORANGE SANDY	18th-19th
F7	DITCH/STREAM	4	1	33		33 X	X PT			0																											MEDIEVAL-POST MEDIEVAL
F7	DITCH/STREAM	4	1	999		999 X	X BR	UN-FROGGED		0																		?	?	65						ORANGE, ROUGH SANDY	18th-19th
F7	DITCH/STREAM	5	2	256		128 X	X PT			0															х											15 MM DIAM.	MEDIEVAL-POST MEDIEVAL
F7	DITCH/STREAM	5	2	211		106 2	X BR			0																											MEDIEVAL-POST MEDIEVAL
F7	DITCH/STREAM	5	1	202		202 3	X RI			0																											ROMAN
F7	DITCH/STREAM	5	2	428		214 >	X BR			0																		?	?	100		х	x			WHITE MORTAR, ORANGE	MEDIEVAL-POST MEDIEVAL
F7	DITCH/STREAM	5	1	340		340 X	X BR			0																		?	?	40						YELLOW, SANDY (FLOOR BR	?) MEDIEVAL-POST MEDIEVAL
F7	DITCH/STREAM	5	2	43		22 Y	X PT			0																											MEDIEVAL-POST MEDIEVAL
F7	DITCH/STREAM	6	5	198	3	39.6 X	X PT			0															x											10 MM DIAM.	MEDIEVAL-POST MEDIEVAL
F7	DITCH/STREAM	6	1	50		50 X	X BR			0																											MEDIEVAL-POST MEDIEVAL
L3	TOP SOIL/SUB SOIL	2	2	77		39 X	X PT			0																											MEDIEVAL-POST MEDIEVAL
L3	TOP SOIL/SUB SOIL	2	4	130		33 X	K BR			0																											MEDIEVAL-POST MEDIEVAL
L3	TOP SOIL/SUB SOIL	2	1	352		352 X	X BR			0																										OR, PEBBLES, WHITE NODS	MEDIEVAL-POST MEDIEVAL
L3	TOP SOIL/SUB SOIL	2	5	507		101 >	X BR			0																		?	?	56						BUFF	MEDIEVAL-POST MEDIEVAL
L3	TOP SOIL/SUB SOIL	2	1	35		35 X	X BR			0																										CREAM, DENSE	MEDIEVAL-POST MEDIEVAL

Appendix 4 Animal bone

NCS (non-countable speciments)

Context	Finds no.	Taxon	NCS species total	Comments
F5	1	Bos taurus (domestic cattle)	6	Femur (proximal fused), upper molars/premolars and a pelvic fragment.
F5	1	Ovis/Capra (sheep/goat)	1	Metatarsal, proximal fused.
F5	1	Large mammal	6	Skull and vertebrae fragments.
F5	1	Medium mammal	2	Mandible fragments.
F7	3	Large mammal	1	
F7	4	Bos taurus (domestic cattle)	2	Horn core and a tibia diaphysis fragment (dog gnawed and chopped).
F7	5	Bos taurus (domestic cattle)	1	Tibia with unfused proximal metaphysis.
F7	6	Large mammal	4	Tibia and femur fragments. Probably cattle?
F7	7	Large mammal	1	
F7	7	Equus caballus (horse)	1	Proximal radius fragment (fused).
F7	7	Bos taurus (domestic cattle)	3	Upper molar, metacarpal, and skull fragments (occipital condyles).
F7	7	Ovis/Capra (sheep/goat)	2	Mandible and metacarpal fragments.
L3	2	Medium mammal	1	Vertebrae fragment.

The large and medium mammal categories include bone fragments that were not closely identifiable to species level. Large mammal includes cattle, horse, and possibly larger deer species. Medium mammal is likely to be sheep/goat but could also include smaller deer species.

Measurement data

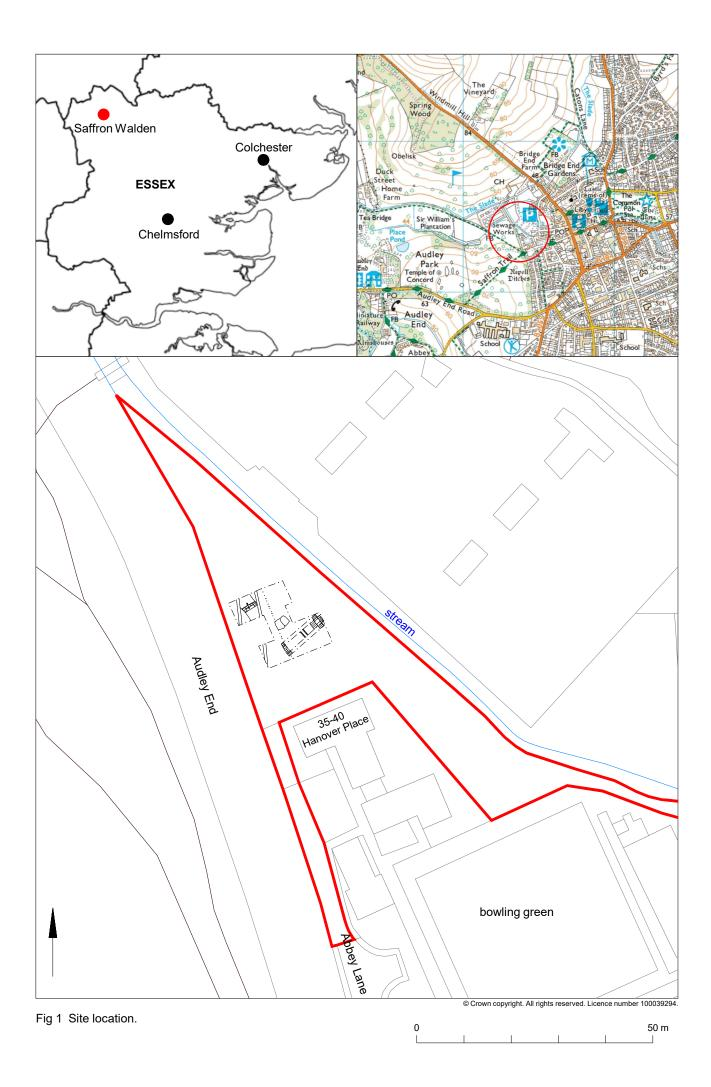
Bos taurus (domestic cattle) metatarsal

Context	Finds no.	GL	SD	B at F	BFd	BFdm	a1	Ddm	a3	BFdI	b4	Ddl	9q
F7	7	197	21.8	44.4	49.3 a	24.1 a	21.1 a	27.8 a	24.6 a	22.1	19 a	27.1	24.9

a = Surface of bone abraded where measurement taken.

M.W.S data

Context	Finds no.	Skeletal part	Taxon	M1	M2	М3	M.W. S
F7	5	Mandible	Ovis/Capra (sheep/goat)	m	g	g	41



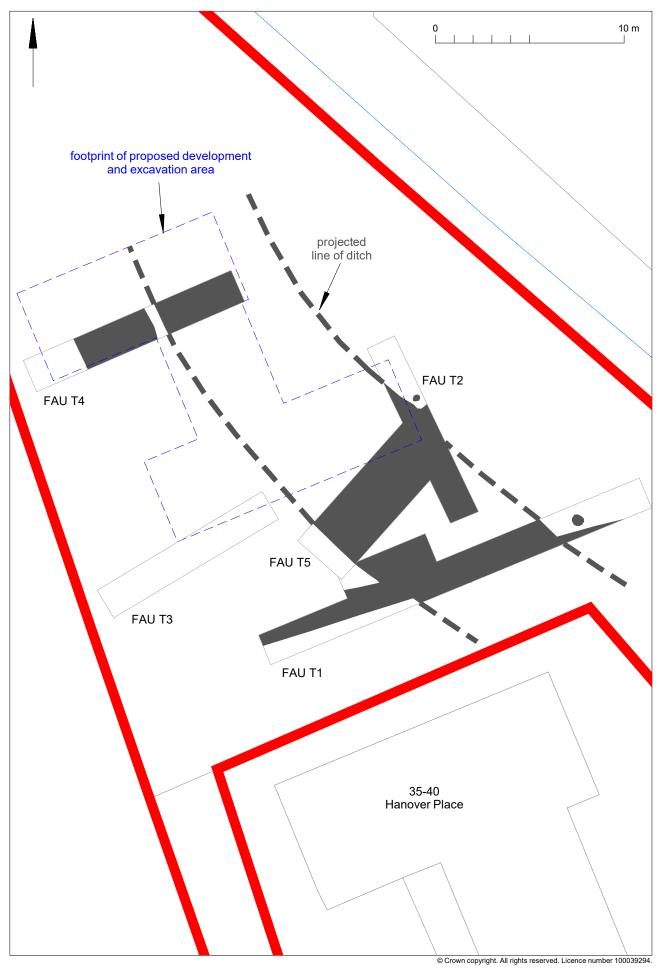
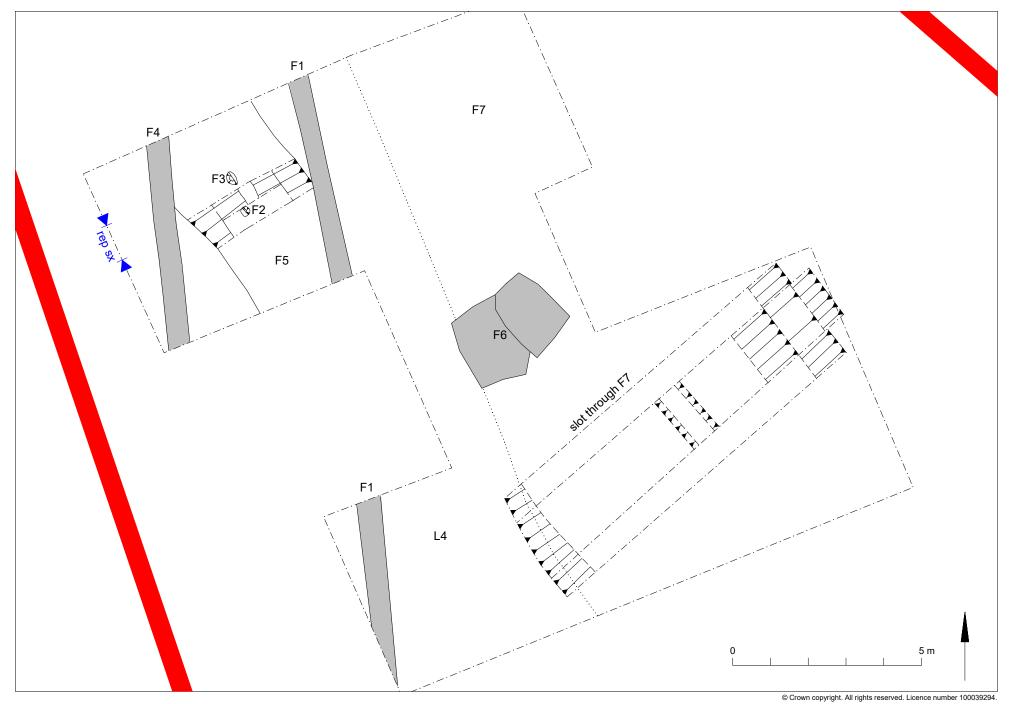
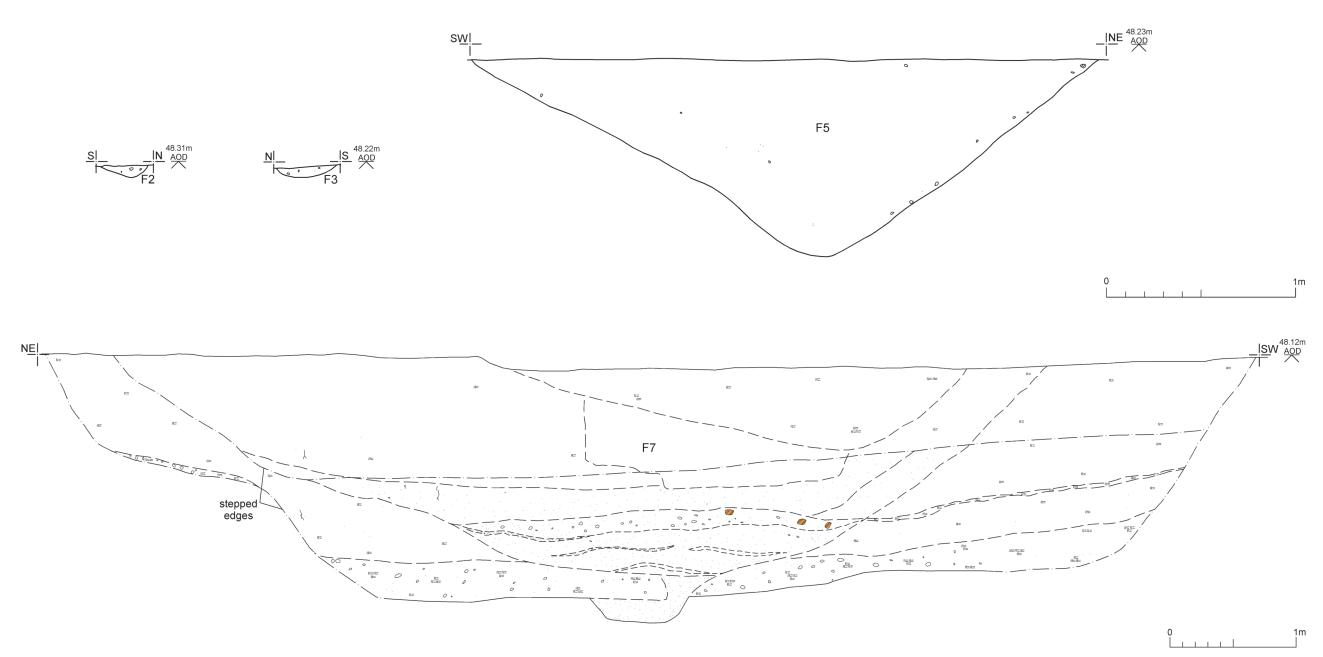
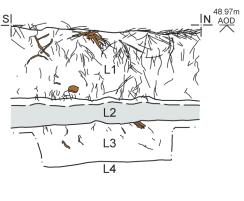


Fig 2 Detail of excavation area in relation to 2001 evaluation results.







1m

0 |______ sand See small stones II = i clay I ≥ post-Roman brick and tile dense chalky layer N toots

Fig 4 Feature and representative sections.

OASIS DATA COLLECTION FORM: England

List of Projects | Manage Projects | Search Projects | New project | Change your details | HER coverage | Change country | FAQs | Log out

Printable version

OASIS ID: colchest3-421535

Project details

Project name Archaeological excavation on land north of 35-40 Hanover Place, Abbey Lane, Saffron Walden, Essex, CB10 1DG

Short description of the project An archaeological excavation was carried out on land north of 35-40 Hanover Place, Abbey Lane, Saffron Walden, Essex in advance of groundworks for the construction of a new dwelling. Located between the Audley End Estate and a small stream, archaeological evaluation on the site in 2001 had previously revealed one side of a large post-medieval ditch along with three postholes, two pits and two gullies/ditches which produced material of 17th/18th century date. One of the aims of the current project was to excavate a complete section across the width of the large post-medieval ditch identified in 2001. Excavation at the site has, however, proved that the ditch is in fact a series of infill layers, c 2m thick, dating from the late 17th to the 18th centuries. To the west of the projected edge of these infill layers was another possible ditch feature, however this feature could potentially also be a soil layer within the infill. Modern pits, postholes and service trenches were the only other features present on the site.

Project dates	Start: 25-05-2021 End: 28-05-2021
Previous/future work	Yes / Not known
Any associated project reference codes	2021/05c - Contracting Unit No.
Any associated project reference codes	UTT/17/3540 - Planning Application No.
Any associated project reference codes	HPSW21 - HER event no.
Any associated project reference codes	SAFWM: 2021.26 - Museum accession ID
Type of project	Recording project
Site status	None
Current Land use	Vacant Land 2 - Vacant land not previously developed
Monument type	INFILL Post Medieval
Significant Finds	POTTERY Post Medieval
Significant Finds	CERAMIC BUILDING MATERIAL Post Medieval
Significant Finds	CLAY TOBACCO PIPE Post Medieval
Significant Finds	GLASS Post Medieval
Investigation type	""Open-area excavation""
Prompt	Planning condition

Project location

 Country
 England

 Site location
 ESSEX UTTLESFORD SAFFRON WALDEN land north of 35-40 Hanover Place, Abbey Lane

 Postcode
 CB10 1DG

 Site locardinates
 0.22 Hectares

 Site coordinates
 TL 5340 3835 52.021877034118 0.235949716788 52 01 18 N 000 14 09 E Point

 Height OD / Dept
 Min: 45.92m Max: 46.2m

Project creators

Name of Organisation	Colchester Archaeological Trust
Project brief originator	HEM Team Officer, ECC
Project design originator	Laura Pooley
Project director/manager	Chris Lister
Project supervisor	Nigel Rayner
Type of sponsor/funding body	Landowner

Project archives

Physical Archive Saffron Walden Museum recipient

Physical Archive ID SAFWM: 2021.26 Physical Contents "Animal Bones","Ceramics","Glass","Metal" Digital Archive Saffron Walden Museum recipient Digital Archive ID SAFWM: 2021.26 Digital Contents "other" Digital Media "Images raster / digital photography", "Survey", "Text" available Paper Archive Saffron Walden Museum recipient Paper Archive ID SAFWM: 2021.26 "other" Paper Contents Paper Media "Miscellaneous Material", "Photograph", "Report", "Section" available

Project bibliography 1

Grey literature (unpublished document/manuscript)

	Grey literature (unpublished document/manuscript)
Publication type	
Title	Archaeological excavation on land north of 35-40 Hanover Place, Abbey Lane, Saffron Walden, Essex, CB10 1DG: May 2021
Author(s)/Editor(s)	Pooley, L.
Other bibliographic details	CAT Report 1684
Date	2021
lssuer or publisher	Colchester Archaeological Trust
Place of issue or publication	Colchester
Description	A4 ring-bound loose leaf
URL	http://cat.essex.ac.uk/all-reports.html
Entered by	Laura Pooley (lp@catuk.org)
Entered on	5 July 2021



 OASIS:
 Please e-mail Historic England for OASIS help and advice

 © ADS 1996-2012 Created by Jo Gilham and Jen Mitcham, email Last modified Wednesday 9 May 2012

 Cite only: http://www.oasis.ac.uk/form/print.cfm?id=425364 for this page

Cookies Privacy Policy