

Colchester Archaeological Trust

CAT Report 1776

Archaeological monitoring at 46 Churchfields, West Mersea, Essex, CO5 8QN: May 2019 Planning reference: 182881

Museum Accession Code: COLEM:2019.19

CHER Event no.: ECC4314

OASIS ref.: colchest3-345013

Grid Reference: TM 00884 12847 (centre)

Number of site visits: 2

Dates of visit: 28th-29th May 2019

Nature of the work: Observation of groundworks for a new garage. The proposed rear extension did not happen.

Reason for condition: The development site is located within an area of known Roman occupation on Mersea Island.

% of total seen: 100% of the groundworks.

Results: The following groundworks were monitored by a CAT archaeologist in response to a brief set by Dr Jess Tipper of Colchester Borough Council Planning Services.

An area covering 78m^2 was mechanically stripped of roughly 0.10m of turf. Approximately 34m of foundation trenching was then excavated within this area. The trench was cut through modern made ground (L1, c 0.45m thick, hard dry medium yellow/brown clayey silt with inclusions of CBM, coal and rare stones) onto the natural (L2, c 0.45m below current ground level, firm moist medium orange/brown clay with occasional stones). The trench was 0.65m wide and 0.45m deep.

Nothing of archaeological significance was uncovered. All that was found was a modern garage inspection pit was present.

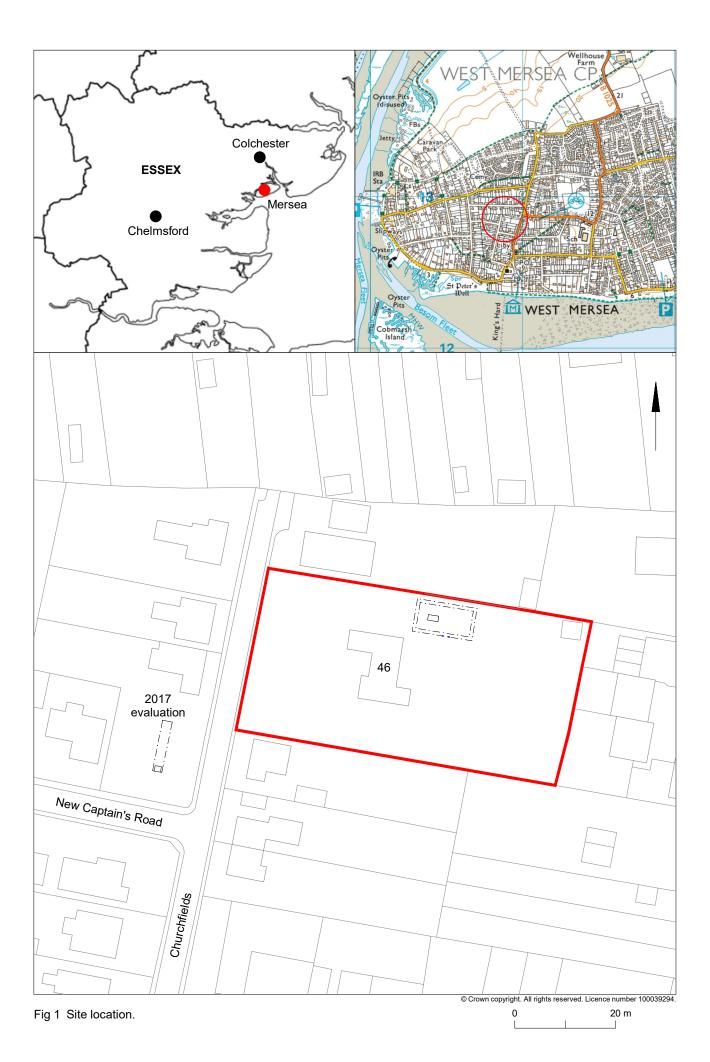


Photograph 1 Site shot - view south-west



Photograph 2 Completed foundation trenching with inspection pit - view south

Recorded by: Sarah Veasey (sv@catuk.org)	Date: 17/02/2022
Checked by: Philip Crummy (pc@catuk.org)	Date: 24/02/2022



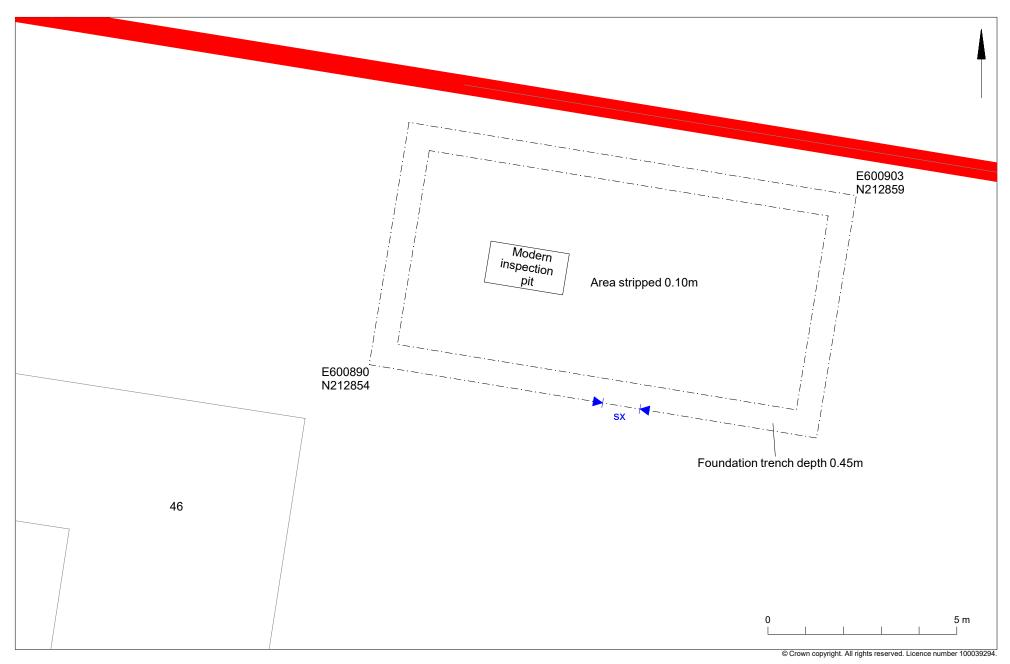


Fig 2 Results.

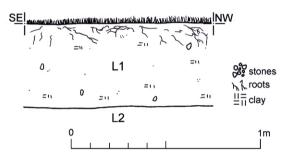


Fig 3 Representative section.

Summary for colchest3-345013

OASIS ID (UID)	colchest3-345013
Project Name	Continuous archaeological recording at 46 Churchfields, West Mersea, Essex, CO5 8QN
Sitename	
Activity type	WATCHING BRIEF
Project Identifier(s)	2019/03c
Planning Id	182881
Reason For Investigation	Planning requirement
Organisation Responsible for work	Colchester Archaeological Trust
Project Dates	28-May-2019 - 29-May-2021
Location	46 Churchfields, West Mersea, Essex
	NGR : TM 00884 12847
	LL: 51.7782232190917, 0.910619643295176
	12 Fig : 600884,212847
Administrative Areas	Country : England
	County : Essex
	District : Colchester
	Parish : West Mersea
Project Methodology	An area of covering 78m square was mechanically-stripped down roughly 0.10m. Approximately 34m of foundation trenching was then excavated within this area
Project Results	The trench was cut through modern made ground (L1, c 0.45m thick, hard dry medium yellow/brown clayey silt with inclusions of CBM, coal and rare stones) onto the natural (L2, firm moist medium orange/brown clay with occasional stones). The trench was 0.65m wide and 0.45m deep.
	Nothing of archaeological significance was uncovered but a modern garage inspection pit was present.
Keywords	
Funder	
HER	Colchester Borough Council - unRev - STANDARD
Person Responsible for work	S, Veasey
HER Identifiers	
Archives	Digital Archive - to be deposited with Archaeology Data Service Archive