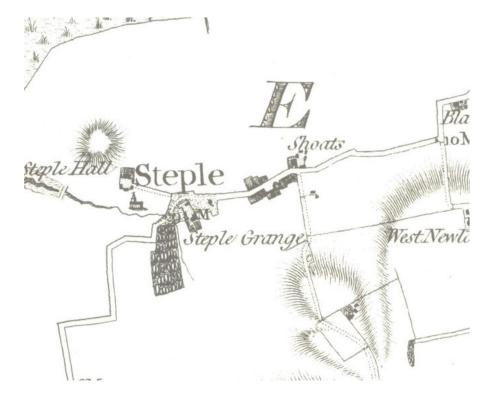
## Colchester Archaeological Trust



CAT Report 2031 issued March 2024

Archaeological evaluation at The Sun and Anchor, The Street, Steeple, Essex, CM0 7RH: February 2024



CAT project ref.: 2024/02h ECC code: STPSA24

### Archaeological evaluation at The Sun and Anchor, The Street, Steeple, Essex, CM0 7RH: February 2024

NGR: TL 93580 02987 (centre)

Planning ref.: FUL/MAL/19/01163

CAT project ref.: 2024/02h CAT Report 2031

ECC code: STPSA24
OASIS id: colchest3-522813

# report prepared by Dr Elliott Hicks with contributions by Dr Matthew Loughton & Laura Pooley

# fieldwork by Nigel Rayner with Matthew Perou & Ziya Eksen

### commissioned by E&M Design Partnership on behalf of Lauren Nicole Homes Ltd

Prepared by:	Dr Elliott Hicks	Junior Project Officer
Reviewed by:	Laura Pooley	Post Excavation Manager
Reviewed and approved by:	Howard Brooks	Director of Archaeology
Issued:	18/03/2024	

#### **Colchester Archaeological Trust**

Roman Circus House, Roman Circus Walk, Colchester, Essex CO2 7GZ

telephone: 01206 501785 email: services@catuk.org website: www.catuk.org

#### Contents

<ul> <li>Summary</li> <li>Introduction</li> <li>Archaeological background</li> <li>Aims</li> <li>Results</li> <li>Finds</li> <li>Conclusion</li> <li>Acknowledgements</li> <li>References</li> <li>Abbreviations and glossary</li> <li>Contents of archive</li> <li>Archive deposition</li> </ul>		
Appendix 1 Co	ontext list	9
Figures		after p9
OASIS summa	ry sheet	
	raphs, tables, maps and figures from Chapman and André's map of Essex, 1777	
Photograph 1 Photograph 2 Photograph 3 Photograph 4	T2 trench shot – looking west south-west T3 trench shot – looking east north-east T5 trench shot – looking south south-west Codd bottle from L1	3 3 4 5
Table 1 Table 2	Summary of the pottery and CBM Approximate dates for the individual features	4 5
Map 1	Extract from Essex LXIII.NW, rev. 1895; pub. 1898	6
Fig 1 Fig 2 Fig 3 Fig 4	Site location and trench layout in relation to proposed Results Trench results Feature and representative sections	development

#### 1 Summary

An archaeological evaluation (five trial-trenches) was carried out at The Sun and Anchor, The Street, Steeple, Essex, in advance of the construction of a new residential development. The site lies in the midst of numerous historic buildings and west of two Late Iron Age or Roman 'red hills' and the purported location of a medieval castle. Excavations at the site revealed a Bronze Age or Early Iron Age tree-throw, the foundations of an 18th- or 19th-century building depicted on late 19th-century Ordnance Survey mapping of the area, and two ditches and a pit, all of which were modern and likely the product of agricultural activity.

#### 2 Introduction (Fig 1)

This is the report for an archaeological evaluation carried out by Colchester Archaeological Trust (CAT) at The Sun and Anchor, The Street, Steeple, Essex during 20th-21st February 2024. The work was commissioned by E&M Design Partnership on behalf of Lauren Nicole Homes Ltd and took place in advance of the construction of a new residential development.

In response to consultation with Essex County Council Place Services (ECCPS), the Historic Environment Advisor advised that, to establish the archaeological implications of this application, the applicant should be required to commission a scheme of archaeological investigation in accordance with the *National Planning Policy Framework* (MHCLG 2023).

All archaeological work was carried out in accordance with a *Brief for trial trenching and excavation at The Sun and Anchor, The Street, Steeple* written by Maria Medlycott (ECCPS 2023). A written scheme of investigation (WSI) was prepared by CAT in response to the brief and agreed with ECCPS (CAT 2024).

In addition to the project Brief and WSI, all fieldwork and reporting was undertaken in accordance with:

- Management of Research Projects in the Historic Environment (MoRPHE) (Historic England 2015).
- Professional standards of the Chartered Institute for Archaeologists, including its Code of Conduct (CIfA 2020a-b, 2022, 2023a-b),
- East of England standards and frameworks published by East Anglian Archaeology (Brown & Glazebrook 2000, Gurney 2003, Medlycott 2011) and the recent review updates on https://researchframeworks.org/eoe/
- Relevant health and safety guidelines and requirements (CAT 2024).

#### 3 Archaeological background

The following archaeological background includes extracts of the ECC Brief and Essex Historic Environment Records (EHER) held at Essex County Council, County Hall, Chelmsford, Essex (accessed via <a href="http://www.heritagegateway.org.uk">http://www.heritagegateway.org.uk</a>).

The proposed development site is located in the village of Steeple, a historic settlement located approximately 3km to the south of the River Blackwater.

Immediately east of the site is a pair of Grade II listed buildings, Sun Cottage and Anchor Cottage (NHLE No. 1237576, EHER 38711). The timber-framed cottages are late 17th-century in date, with later alterations. Prior to the construction of the modern building, the Sun and Anchor pub was housed in Sun Cottage. Further listed buildings within the vicinity of the proposed development site include an 18th-century cottage (NHLE No. 1247905, EHER 387112), a 19th-century cottage (NHLE No. 1237560, EHER 38704) and a 20th-century pump house with adjoining 18th- or 19th-century cottages (NHLE No. 1237561, EHER 38705, 38706) and a cast iron wheel pump (NHLE No. 1237572). Due to the site's proximity to these historic buildings, there is the possibility of archaeological remains associated with the early development of the village to be identified, especially along the road frontage.

Roughly 100m to the west is the village church of St Lawrence and All Saints (NHLE No. 1237575, EHER 12097). The church was built in 1882, by renowned Essex architect Frederic Chancellor. It was constructed using materials from an earlier church, which was originally built in the 12th century.

Late Iron Age or Roman 'red hills' have been recorded lying in a field some 615m west of the site (EHER 12047). A medieval castle was purportedly located here also (EHER 12046).

The Geology of Britain viewer (1:50,000 scale<sup>1</sup>) shows the site has a bedrock geology of London Clay Formation (clay, silt and sand).

#### 4 Aims

The aims of the archaeological evaluation were to record the extent of any surviving archaeological deposits and to assess the archaeological potential of the site to allow the ECCHEA to determine if further investigation is required.

#### **5 Results** (Figs 2-5)

Five trial-trenches were excavated under the supervision of a CAT archaeologist. All trenches were 10m long and 1.8m wide except for trench T2, an L-shaped trench which was 20m long and 1.8m wide.

Trench T5 was cut through modern cobbles and crush (L1, c 0.45-0.55m thick), topsoil (L2, c 0.19-0.3m thick) and subsoil (L3, c 0.24-0.25m thick) onto natural (L4, encountered at a depth of 0.99m below current ground level [bcgl]). Trench T1 was cut through L2 (c 0.28-0.31m thick) onto L4. The remainder of the trenches were cut through L2 (0.2-0.51m thick) and L3 (0.21-0.3m thick) onto L4 (encountered at a depth of 0.43-0.8m bcgl).

There were no archaeological remains in trench T1. A full context list with soil descriptions and dimensions can be found in Appendix 1.

#### Trench 2

Tree-throw F9 and pit or tree-throw F10 were uncovered in the middle of the north north-west/south south-east aligned branch of the trench. It is likely that they are the same feature. F9 contained two sherds of Bronze Age or Early Iron Age pottery.

#### Trench 3

Ditch F7 extended along the length of the trench on an east north-east/west south-west alignment. It produced two sherds of mid-12th- to late 14th-century pottery and one sherd of modern pottery. Ditch F8 passed through the western end of the trench on a north-west/south-east alignment, cutting F7. It produced no finds but was modern in date.

<sup>&</sup>lt;sup>1</sup> British Geological Survey – https://geologyviewer.bgs.ac.uk/?



**Photograph 1** T2 trench shot – looking west south-west.



**Photograph 2** T3 trench shot – looking east north-east.

#### Trench 4

Pit F5 lay in the southern half of the trench. The feature yielded no finds. Modern pit F6 occupied the entire northern half of the trench. Natural features F3 and F4 were also excavated.

#### Trench 5

Two brick wall foundations – F1 and F2 – were uncovered. F1 passed through the southern end of the trench on a north north-west/south south-east alignment; F2 entered the northern end of the trench from the west on an east north-east/west south-west alignment, turning south south-east and passing beyond its eastern limit of excavation. The wall foundations were constructed from soft red unfrogged bricks set in white mortar and dated from the early 18th to the mid-19th century.



**Photograph 3** T5 trench shot – looking south south-west.

#### 6 Finds

#### 6.1 Pottery and CBM

by Dr Matthew Loughton

The evaluation uncovered a small assemblage of pottery and ceramic building material (henceforth CBM) consisting of 11 sherds with a weight of 6.7kg (Table 1). The mean sherd weight is high at 613g, and this reflects the recovery of two complete bricks.

Ceramic material	No.	Weight (g)	MSW (g)
Pottery	5	46	9
CBM	6	6,702	1,117
All	11	6,748	613

Table 1 Summary of the pottery and CBM.

#### **Prehistoric pottery**

Two sherds (29g) of oxidised (orange to brown coloured) flint-tempered handmade pottery were recovered from tree-throw F9. This material probably dates to the Bronze Age or Early Iron Age.

#### Medieval and modern pottery

Post-Roman pottery was recorded according to the fabric groups from *CAR* **7** (2000). Two small (3g) sherds of medieval sandy greyware (fabric F20) pottery dating to *c* 1150-1375/1400 came from ditch F7, along with a sherd of modern stoneware (fabric F45M) pottery (14g).

#### Ceramic building material (CBM)

The CBM consists of one fragment (78g) of medieval/post-medieval peg-tile from ditch F7. Two complete unfrogged bricks with dimensions of 225/220 mm x 110 mm x 65 mm, dating from the 18th to the early/mid-19th century came from wall foundations F1 and F2. Finally, two (99g) probably modern brick fragments came from ditch F7.

#### Conclusion

Table 2 summarizes the dating evidence for the contexts which contained dateable pottery and CBM

Context	Description	Prehistoric	Post-Roman	СВМ	Date Approx.
F1	Wall foundation	-	-	BR (unfrogged)	1700/1780-1825/1850
F2	Wall foundation	-	-	BR (unfrogged)	1700/1780-1825/1850
F7	Ditch	-	F20, F45M	BR, PT	Modern
F9	Treethrow	HMF			Bronze Age/Early Iron Age

**Table 2** Approximate dates for the individual features.

#### 6.2 Codd bottle

by Laura Pooley

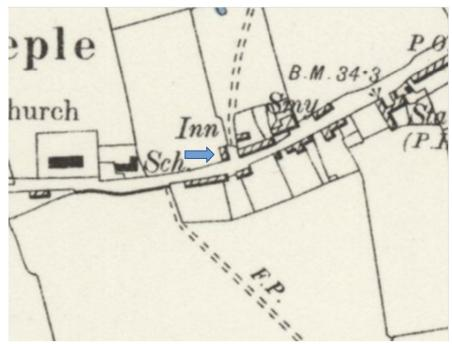
A complete Codd bottle was recovered from L1 (finds no. 1). In pale blue/green, it is embossed MARKHAM / W.S.M / MALDON, and measures 192mm high, 58mm diameter and 446.0g. Codd bottles date from the late 19th to the early 20th century.



Photograph 4 Codd bottle from L1

#### Conclusion

Excavations at this site revealed two wall foundations, two ditches, two pits, a pit or tree-throw, a tree-throw and two natural features. Of these remains, the most significant was tree-throw F9 in trench T2, which contained two sherds of Bronze Age or Early Iron Age pottery, indicating some activity (including possible land clearance) in the vicinity of the site during that period. In trench T5, in the south-eastern corner of the site, two early 18th- to mid-19th-century wall foundations were uncovered. These represent the remains of a structure depicted on Ordnance Survey maps of the area compiled in the late 19th century, which was possibly associated with the Sun and Anchor Inn to the east (see Map 1). The remaining datable features were two modern ditches and a modern pit that were likely the product of agricultural activity.



**Map 1** Extract from Essex LXIII.NW, rev. 1895; pub. 1898 (building indicated by blue arrow)

#### **Acknowledgements**

CAT would like to thank E&M Design Partnership and Lauren Nicole Homes Ltd for commissioning and funding the project. The project was managed by C Lister and A Wightman, with fieldwork carried out by N Rayner with Z Eksen and M Perou. Figures were compiled by C Lister, Z Eksen and E Holloway. The project was monitored for ECCPS by Maria Medlycott.

#### References

Note: all CAT reports, except for DBAs, are available online in PDF format at http://cat.essex.ac.uk

Brown, N &	2000	Research and Archaeology: A Framework for the Eastern Counties 2.
Glazebrook, J		Research agenda and strategy. East Anglian Archaeology Occasional Paper 8 (EAA 8)
CAR <b>7</b>	2000	Colchester Archaeological Report 7: Post-Roman pottery from
		excavations in Colchester, 1971-85, by J Cotter
CAT	2024	Health & Safety Policy
CIfA	2020a	Standard and guidance for the creation, compilation, transfer and
		deposition of archaeological archives. CIfA Chartered Institute for
		Archaeologists; published 2014, revised 2020
CIfA	2020b	Standard and guidance for the collection, documentation, conservation
		and research of archaeological materials. CIfA Chartered Institute for

		Archaeologists; published 2014, revised 2020
ClfA	2022	Code of Conduct. ClfA Chartered Institute for Archaeologists; published 2014. revised 2022
CIfA	2023a	Standard for archaeological field evaluation. ClfA Chartered Institute for Archaeologists
CIfA	2023b	Universal guidance for archaeological field evaluation. ClfA Chartered Institute for Archaeologists
ECC	2008	Tendring District Historic Environment Characterisation Project
ECCPS	2023	Brief for trial trenching and excavation at The Sun and Anchor, The Street, Steeple, by M Medlycott
Gurney, D	2003	Standards for field archaeology in the East of England. East Anglian Archaeology Occasional Papers <b>14</b> (EAA <b>14</b> )
Historic England	2015	Management of Research Projects in the Historic Environment (MoRPHE)
Medlycott, M	2011	Research and archaeology revisited: A revised framework for the East of England. East Anglian Archaeology Occasional Papers 24 (EAA 24)
MHCLG	2023	National Planning Policy Framework (NPPF). Ministry of Housing, Communities and Local Government.

#### 10 Abbreviations and glossary

Bronze Age period from c 2500 – 700 BC
CAT Colchester Archaeological Trust
ClfA Chartered Institute for Archaeologists

context a single unit of excavation, which is often referred to numerically, and can be any

feature, layer or find Essex County Council

ECCHEA Essex County Council Historic Environment Advisor

ECCPS Essex County Council Place Services EHER Essex Historic Environment Record

feature (F) an identifiable thing like a pit, a wall, a drain: can contain 'contexts'

Iron Age period from 700 BC to Roman invasion of AD 43 layer (L) distinct or distinguishable deposit (layer) of material

medieval period from AD 1066 to c 1500 modern period from c AD 1800 to the present

natural geological deposit undisturbed by human activity

NGR National Grid Reference

OASIS Online AccesS to the Index of Archaeological InvestigationS,

http://oasis.ac.uk/pages/wiki/Main

post-medieval from c AD 1500 to c 1800

prehistoric pre-Roman

Roman the period from AD 43 to c AD 410

section (abbreviation sx or Sx) vertical slice through feature/s or layer/s

WSI written scheme of investigation

#### 12 Contents of archive

Finds: tbc after discussion with Colchester Museum

Digital:

ECC

CAT Report 2031

ECC evaluation brief, CAT written scheme of investigation

Digital photographs

Site data Survey data

#### 13 Archive deposition

The archive is currently held by the Colchester Archaeological Trust at Roman Circus House, Roman Circus Walk, Colchester, Essex CO2 7GZ, but will be permanently deposited with Colchester Museum (finds archive) and the Archaeology Data Service (digital archive).

#### © Colchester Archaeological Trust 2024

#### **Distribution list:**

E&M Design Partnership Lauren Nicole Homes Ltd ECC Place Services Historic Environment Advisor Essex Historic Environment Record, Essex County Council

#### Appendix 1 Context list

Context	Trench no.	Finds no.	Interpretation	Context information	Period	
L1	T5	1	Cobbled and crush surface	Firm, moist, medium/dark grey/brown sandy- silty-clay with frequent CBM and mortar pieces with chalk flecks and 1% stones. 0.45-0.55m thick.	19th to early 20th century	
L2	T5	-	Topsoil	Loose/soft, moist/wet dark grey/brown loam with charcoal and CBM flecks. 0.19-0.51m thick.	Undated	
L3	T5	-	Subsoil	Soft, moist/wet medium grey/brown silty-clay with charcoal, oyster shell and CBM flecks. 0.21-0.3m.	Undated	
L4	All	-	Natural	Soft, wet medium yellow/grey/brown clay. Encountered at a depth of 0.28-0.99m bcgl.	Post-glacial	
F1	T5	4	Wall foundation	Unfrogged red bricks set in white mortar.	Early 18th to mid-19th century	
F2	T5	5	Wall foundation	Unfrogged red bricks set in white mortar.	Early 18th to mid-19th century	
F3	T4	-	Natural feature	Soft, moist/wet medium grey/brown silty-clay with 1% stones. Shallow, slightly irregular U-shaped profile. 0.7m wide and 0.1m deep.	Post-glacial	
F4	T4	-	?Natural feature	Soft, wet medium grey/brown silty-clay with 1% stones. Slightly irregular U-shaped profile. Extends beyond limit of excavation (LOE); exposed extent 0.53m wide and 0.14m deep.	Post-glacial	
F5	T4	-	Pit	Firm, wet medium grey/brown silty-clay with 1% stones. U-shaped profile. 0.5m wide and 0.15m deep.	Undated	
F6	T4	-	Pit	Loose/soft, wet medium yellow/orange/grey/brown silty-clay with charcoal and CBM flecks. Feature extended beyond the limit of excavation; 7.69m by 1.8m and 0.84m deep.	Modern	
F7	Т3	2	Ditch	Firm, wet medium brown silty-clay with CBM flecks and 1% stones. Shallow U-shaped profile. 0.8m wide and 0.15m deep. Cut by F8.	Modern	
F8	Т3	-	Ditch	Soft, moist very dark grey/brown clay with 1% stones. Irregular U-shaped profile. 0.7m wide and 0.16m deep. Cuts F7.	Modern	
F9	T2	3	Tree-throw	Firm, wet medium grey/brown silty-clay with 1% stones. Shallow, irregular profile. Extends beyond LOE; exposed extent 1.28m wide and 0.2m deep.	Bronze Age/ Early Iron Age	
F10	T2	-	Pit/tree-throw	Firm, moist grey/brown silty-clay with 1% stones. U-shaped profile. 0.69m wide and 0.12m deep.	Undated	

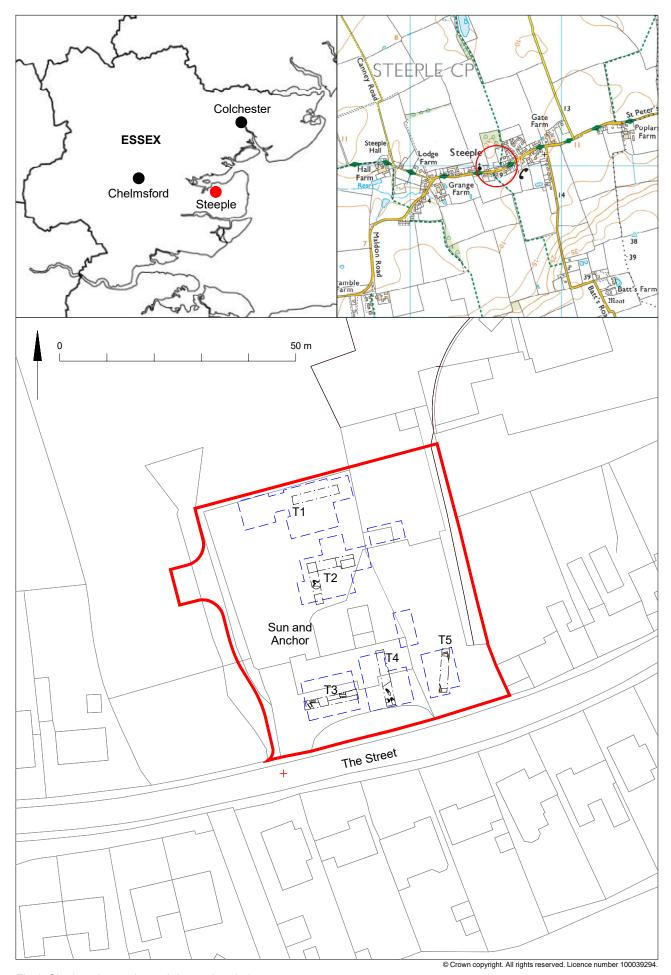


Fig 1 Site location and trench layout in relation to proposed development (dashed blue lines).

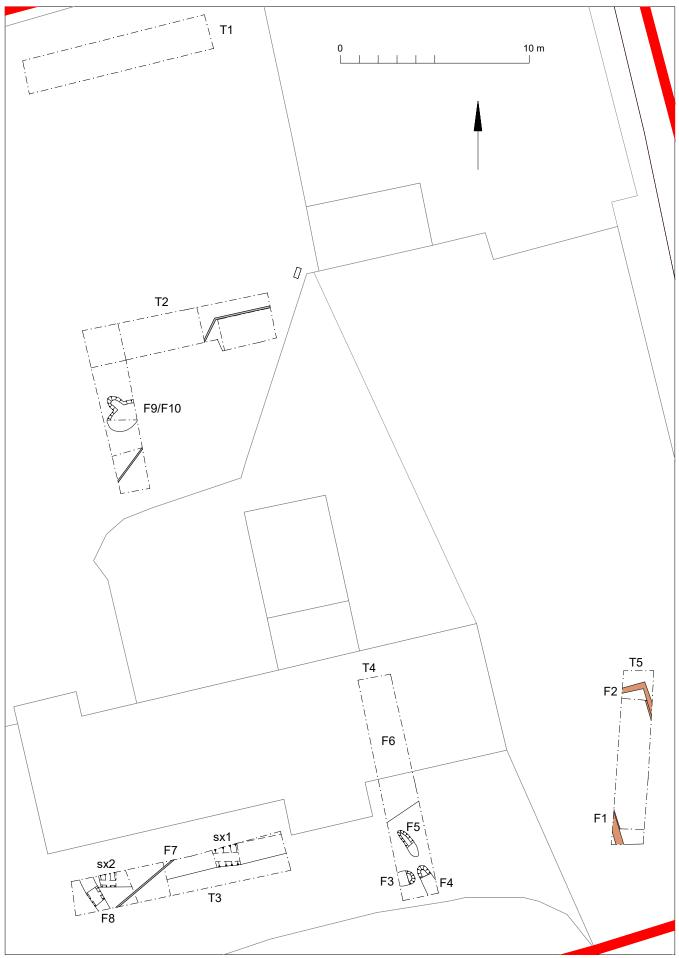


Fig 2 Results

© Crown copyright. All rights reserved. Licence number 100039294.

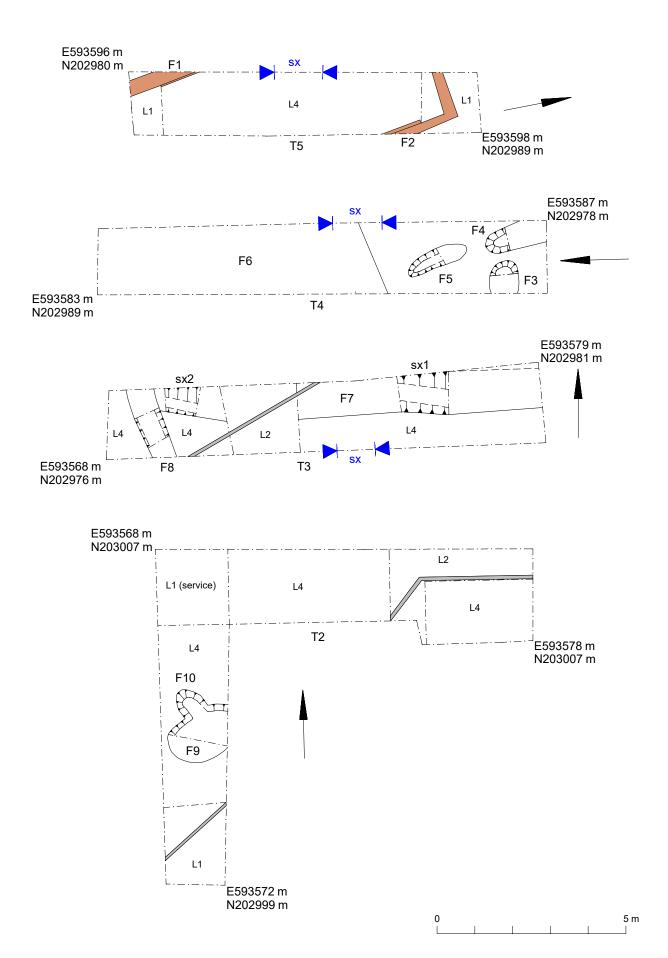


Fig 3 Trench results

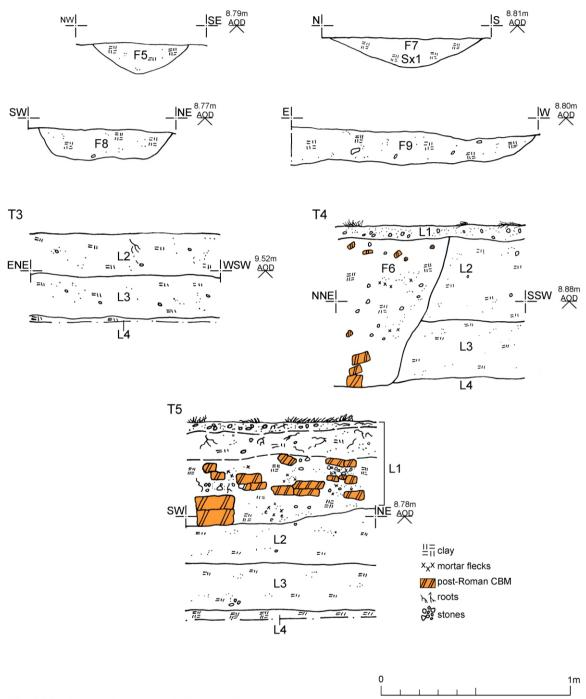


Fig 4 Feature and representative sections.

### **OASIS Summary for colchest3-522813**

OASIS ID (UID)	colchest3-522813
Project Name	Archaeological evaluation at The Sun and Anchor, The Street, Steeple, Essex, CM0 7RH: February 2024
Sitename	The Sun and Anchor, The Street, Steeple, Essex, CM0 7RH
Sitecode	
Project Identifier(s)	2024/02k
Activity type	Evaluation
Planning Id	FUL/MAL/19/01163
Reason For Investigation	Planning: Post determination
Organisation Responsible for work	Colchester Archaeological Trust
Project Dates	20-Feb-2024 - 21-Feb-2024
Location	The Sun and Anchor, The Street, Steeple, Essex, CM0 7RH NGR: TL 93580 02987
	LL: 51.69224906271352, 0.79939981815767
	12 Fig : 593580,202987
Administrative Areas	Country : England
	County/Local Authority : Essex
	Local Authority District : Maldon
	Parish : Steeple
Project Methodology	Archaeological evaluation was carried out as per the brief and WSI.
Project Results	An archaeological evaluation (five trial-trenches) was carried out at The Sun and Anchor, The Street, Steeple, Essex, in advance of the construction of a new residential development. The site lies in the midst of numerous historic buildings and west of two Late Iron Age or Roman 'red hills' and the purported location of a medieval castle. Excavations at the site revealed a Bronze Age or Early Iron Age tree-throw, the foundations of an 18th- or 19th-century building depicted on late 19th-century Ordnance Survey mapping of the area, and two ditches and a pit, all of which were modern and likely the product of agricultural activity.

Keywords	Wall - POST MEDIEVAL - FISH Thesaurus of Monument Types
	Natural Feature - UNCERTAIN - FISH Thesaurus of Monument Types
	Pit - UNCERTAIN - FISH Thesaurus of Monument Types
	Pit - POST MEDIEVAL - FISH Thesaurus of Monument Types
	Pit - 20TH CENTURY - FISH Thesaurus of Monument Types
	Ditch - POST MEDIEVAL - FISH Thesaurus of Monument Types
	Ditch - 20TH CENTURY - FISH Thesaurus of Monument Types
	Tree Throw - BRONZE AGE - FISH Thesaurus of Monument Types
	Tree Throw - EARLY IRON AGE - FISH Thesaurus of Monument Types
	Tree Throw - UNCERTAIN - FISH Thesaurus of Monument Types
	Sherd - BRONZE AGE - FISH Archaeological Objects Thesaurus
	Sherd - EARLY IRON AGE - FISH Archaeological Objects Thesaurus
	Sherd - MEDIEVAL - FISH Archaeological Objects Thesaurus
	Sherd - POST MEDIEVAL - FISH Archaeological Objects Thesaurus
	Sherd - 20TH CENTURY - FISH Archaeological Objects Thesaurus
	Peg Tile - MEDIEVAL - FISH Archaeological Objects Thesaurus
	Peg Tile - POST MEDIEVAL - FISH Archaeological Objects Thesaurus
	Brick - POST MEDIEVAL - FISH Archaeological Objects Thesaurus
	Brick - 20TH CENTURY - FISH Archaeological Objects Thesaurus
	Bottle - POST MEDIEVAL - FISH Archaeological Objects Thesaurus
	Bottle - 20TH CENTURY - FISH Archaeological Objects Thesaurus
Funder	Private or public corporation Lauren Nicole Homes Ltd
HER	Essex HER - unRev - STANDARD
Person Responsible for	
work	2 C VII G TICH COLL
HER Identifiers	HER Event No - STPSA24
Archives	Physical Archive, Digital Archive - to be deposited with Colchester &
	Ipswich Museum Sevice (Colchester Collection);

Report generated on: 18 Mar 2024, 12:18