## Colchester Archaeological Trust



CAT Report 2094 issued October 2024

Archaeological evaluation by trial-trenching on land to the west of Ten Tree Road, Great Waldingfield, Suffolk, CO10 0SD: October 2024



CAT project ref.: 24/09d SCC parish code: WFG 070

# Archaeological evaluation by trial-trenching on land to the west of Ten Tree Road, Great Waldingfield, Suffolk, CO10 0SD: October 2024

NGR: TL 90070 43750 (centre)

Planning district: Babergh Planning ref.: DC/21/00917/FUL

CAT project ref.:24/09d CAT Report 2094 OASIS id: colchest3-527964

SCC parish code: WFG 070 SCCAS monitor: Vincent Monahan

## report prepared by Megan Beale fieldwork by Nigel Rayner and Megan Beale

## commissioned by Heather Gower of Arcady Architects on behalf of Lily Group Holdings

| Prepared by:              | Megan Beale   | Senior Site Assistant   |
|---------------------------|---------------|-------------------------|
| Reviewed by:              | Laura Pooley  | Post Excavation Manager |
| Reviewed and approved by: | Howard Brooks | Senior Associate        |
| Issued:                   | 17/10/2024    |                         |

#### **Colchester Archaeological Trust**

Roman Circus House, Roman Circus Walk, Colchester, Essex CO2 7GZ

tel.: 01206 501785
email: services@catuk.org
web: https://catuk.org

#### Contents

|   | Summary Introduction Archaeological background Aims Results Finds Conclusion Acknowledgements References Abbreviations and glossary Contents of the archive Archive deposition  pendix 1 Context information | 1<br>1<br>1<br>1<br>2<br>5<br>5<br>5<br>5<br>5<br>6<br>6 |
|---|--|--|
| · | pendix 1 Context information   | after p7   |
|   | AT WSI   | and pr   |

### OASIS summary sheet

#### List of photographs and figures

Cover: General site shot from T5, looking north.

| Photograph 1 | F1, looking west.  | 2 |
|--------------|--|---|
| Photograph 2 | Representative section and partial section of F2, looking north. | 3 |
| Photograph 3 | Trench 1, looking south.   | 3 |
| Photograph 4 | Trench 4, looking east.  | 4 |
| Photograph 5 | Trench 5, looking south-east.                                    | 4 |
|              |  |   |

- Figure 1 Site location and trench results.
- Figure 2 Detailed trench results.
- Figure 3 Feature and representative sections.

#### 1 Summary

An archaeological evaluation (five trial-trenches) was carried out on land west of Ten Tree Road, Great Waldingfield, Suffolk in advance of the construction of a new grain store. The footprint of this new grain store lies directly in the proposed line of a Roman road. Despite this, only a tree- throw and modern pit were found during the evaluation.

#### **2 Introduction** (Fig 1)

This report presents the results of an archaeological evaluation undertaken by the Colchester Archaeological Trust (CAT) on land west of Ten Tree Road, Great Waldingfield, Suffolk on 14th October 2024. The work was commissioned by Heather Gower of Arcady Architects on behalf of Lily Group Holdings and took place during groundworks for the construction of a collaborative grain store adjacent to an existing grain store.

In response to consultation with the Suffolk County Council Archaeological Service (SCCAS) the Senior Archaeological Advisor (SCCSSA) Matt Baker advised that in order to establish the archaeological implications of this application, the applicant should be required to commission a scheme of archaeological investigation in accordance with the *National Planning Policy Framework* (MHCLG 2023).

All archaeological work was carried out in accordance with a *Brief for a Trenched Archaeological Evaluation*, written by Matt Baker and detailing the required archaeological work (SCCAS 2021), and a written scheme of investigation (WSI) prepared by CAT in response to the brief and agreed with SCCAS (CAT 2024).

In addition to the project Brief and WSI, all fieldwork and reporting was undertaken in accordance with:

- Professional standards of the Chartered Institute for Archaeologists, including its Code of Conduct (CIfA 2022 and 2023a-b)
- East of England Standards and Frameworks published by East Anglian Archaeology (Gurney 2003, Medlycott 2011) and the recent review updates on https://researchframeworks.org/eoe/
- SCC requirements for a trenched archaeological evaluation (SCCAS 2024)
- The project digital management plan (Appendix 1)
- Relevant Health & Safety guidelines and requirements (CAT 2024).

#### 3 Archaeological background

The following archaeological background draws on the Suffolk Historic Environment Record (accessible via Suffolk Heritage Explorer (<a href="https://heritage.suffolk.gov.uk/">https://heritage.suffolk.gov.uk/</a>).

The SCCAS brief states that 'with the proposed new building lying directly on the line of a Roman Road (ACT 019). As a result, there is a high potential for the discovery of belowground heritage assets of archaeological importance within the area of the development site.' (SCC 2021).

#### 4 Aims

The aims of the archaeological evaluation were to record the extent of any surviving archaeological deposits and to assess the archaeological potential of the site to allow the SCCAS to determine if further investigation is required.

#### **5 Results** (Figs 1-2)

Five trenches were machine-excavated under the supervision of a CAT archaeologist. All trenches measured 10m long by 1.8m wide and were excavated to depths of between 0.34-0.84m below current ground level (bcgl), including sondages. Trenches 1, 3 and 5 were north-west/south-east in alignment, and trenches 2 and 4 were north-east/south-west in alignment.

Three horizons were noted across all five trenches. Grassy topsoil (L1, c 0.15m thick) covered a mixed subsoil/accumulation layer (L2, c 0.3m thick). This sealed a stony, silty-clayey natural (L3, from c 0.45m bcgl). A full context list can be seen in Appendix 1.

#### Trench 1

There were no archaeological remains in Trench 1.

#### Trench 2

There were no archaeological remains in Trench 2.

#### Trench 3

There were no archaeological remains in Trench 3.

#### Trench 4

A large pit-like feature (F2) was present at the north-east end of the trench. It measured at least 1.8m by 5m, but extends beyond the limit of excavation (LOE). It is at least 0.7m deep, however the base was not reached. Brick fragments noted in the fill suggest the pit is modern in date.

#### Trench 5

A small, sub-oval tree-throw (F1) was excavated at the south end of the trench. It measures at least 0.9m by 0.65m and 0.25m deep.



Photograph 1 F1, looking west.



Photograph 2 Representative section and partial section of F2, looking north.



Photograph 3 Trench 1, looking south.



Photograph 4 Trench 4, looking east.



Photograph 5 Trench 5, looking south-east.

#### 6 Finds

There were no finds recovered during the evaluation.

#### 7 Conclusion

Despite being in an area with high archaeological potential, a single tree-throw and large modern pit were only found. The trenches were aligned so that they might catch a section of the Colchester-Long Melford Roman Road (Margary 322; WFG 015 and ACT 019). However it is possible this road instead is further to the west, as suggested by field investigations from 1979 (SUF 102). This evaluation did also not find any evidence of WWII activity related to Sudbury Airfield (ACT 029).

#### 8 Acknowledgements

CAT thanks Heather Gower of Arcady Architects and Lily Group Holdings for commissioning and funding the work. The project was managed by A Wightman and C Lister and carried out by N Rayner and M Beale. Figures were prepared by M Beale. The project was monitored for SCCAS by Vincent Monahan.

#### 9 References

Note: all CAT reports, except for DBAs, are available online in PDF format at http://cat.essex.ac.uk

| Brown, N &    | 2000  | Research and Archaeology: A Framework for the Eastern Counties 2. Research   |
|---------------|-------|--|
| Glazebrook, J |       | agenda and strategy. East Anglian Archaeology Occasional Paper 8 (EAA 8).  |
| CAT           | 2024  | Health & Safety Policy. Colchester Archaeological Trust.   |
| CAT           | 2024  | Written Scheme of Investigation for an evaluation by trial-trenching on land to the  |
| OKA           | 0000  | west of Ten Tree Road, Great Waldingfield, Suffolk, CO10 0SD:  |
| ClfA          | 2022  | September 2024.  Code of Conduct.  |
| CIfA          | 2023a | Standard for archaeological field evaluation.  |
| ClfA          | 2023b | Universal guidance for archaeological field evaluation.  |
| Gurney, D     | 2003  | Standards for field archaeology in the East of England. East Anglian   |
| - ,,          |       | Archaeology  |
|               |       | Occasional Papers 14 (EAA 14).   |
| Historic      | 2015  | Management of Research Projects in the Historic Environment  |
| England       |       | (MoRPHE).  |
| Margary, I D  | 1973  | Roman Roads in Britain (3rd ed.)   |
| Medlycott, M  | 2011  | Research and archaeology revisited: A revised framework for the East of England. East Anglian Archaeology Occasional Papers 24 (EAA 24). |
| MHCLG         | 2023  | National Planning Policy Framework. Ministry of Housing, Communities and Local   |
|               |       | Government.  |
| SCCAS         | 2021  | Brief for a Trenched Archaeological Evaluation at Grain Store to the West  |
|               |       | of Ten Tree Road, Great Waldingfield. By M Baker.  |
| SCCAS         | 2023b | Archaeological Archives in Suffolk: Guidelines for Preparation and Deposition  |
| SCCAS         | 2024  | Requirements for a Trenched Archaeological Evaluation.   |

#### 10 Abbreviations and glossary

CAT Colchester Archaeological Trust
ClfA Chartered Institute for Archaeologists

context specific location of finds on an archaeological site

feature (F) an identifiable thing like a pit, a wall, a drain: can contain 'contexts'

HER Historic Environment Record

layer (L) distinct or distinguishable deposit (layer) of material

modern period from c AD 1800 to the present

natural geological deposit undisturbed by human activity

NGR National Grid Reference

OASIS Online AccesS to the Index of Archaeological InvestigationS,

http://oasis.ac.uk/pages/wiki/Main

post-medieval from c AD 1500 to x1800

prehistoric pre-Roman

SCC Suffolk County Council

SCCAS Suffolk County Council Archaeological Service SCCSAA Suffolk County Council Senior Archaeological Advisor

section (abbreviation sx or Sx) vertical slice through feature/s or layers

WSI Written Scheme of Investigation

#### 11 Contents of archive

Finds: none
Digital record
CAT Report 2094
Digital photographs
Graphics files

Site data (including scans of original plans/sections)

Survey data

#### 12 Archive deposition

The digital archive is currently held by the Colchester Archaeological Trust at Roman Circus House, Roman Circus Walk, Colchester, Essex CO2 7GZ, but will be permanently deposited with the Archaeological Data Service.

#### © Colchester Archaeological Trust 2024

#### **Distribution list:**

Heather Gower, Arcady Architects Lily Group Holdings Vincent Monahan, Suffolk County Council Archaeological Service Suffolk Historic Environment Record

#### Appendix 1 Context list

| Context | Context type         | Description   | Date                  |
|---------|----------------------|---|-----------------------|
| L1      | Topsoil              | Friable dry/moist medium grey/brown silty clay and inclusions of: stone 5% tile/brick 1%          | Modern                |
| L2      | Subsoil/accumulation | Friable/firm dry/moist medium grey/brown silty clay and inclusions of: stone 3% tile/brick 1%     | Post-medieval/ modern |
| L3      | Natural              | Firm dry medium yellow/orange clayey silt and inclusions of: stone 10%                            | Post-glacial          |
|         |                      |   |                       |
| F1      | Tree-throw           | Soft/friable dry/moist light/medium orange/grey/<br>brown clayey silt and inclusions of: stone 2% | Undated               |
| F2      | Pit                  | Friable/firm dry medium grey/brown clayey with brick flecks and inclusions of: stone 2%           | Modern                |

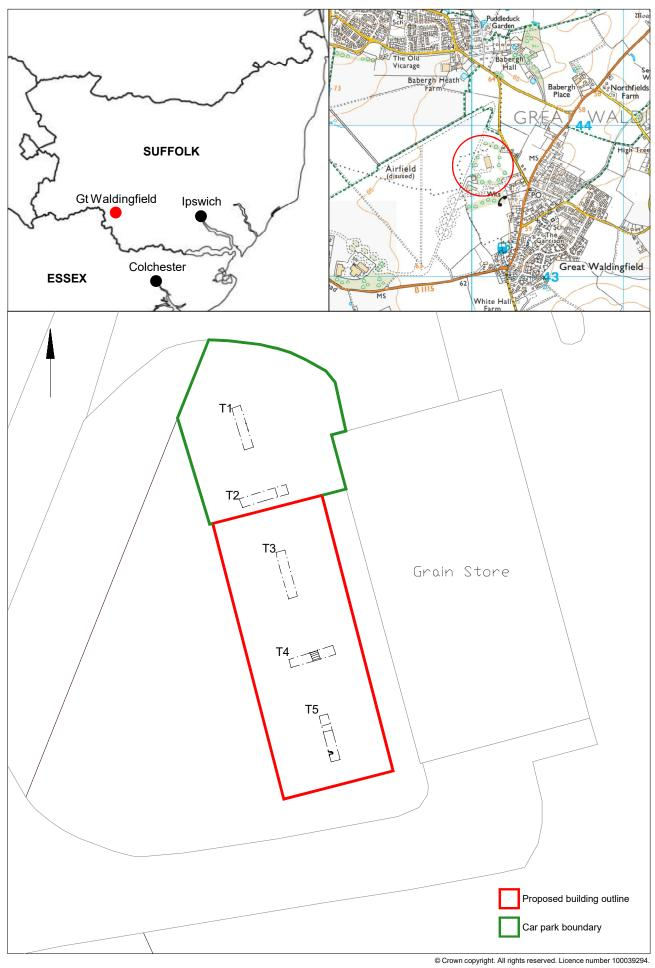


Fig 1 Site location and trench results.

0 50 m

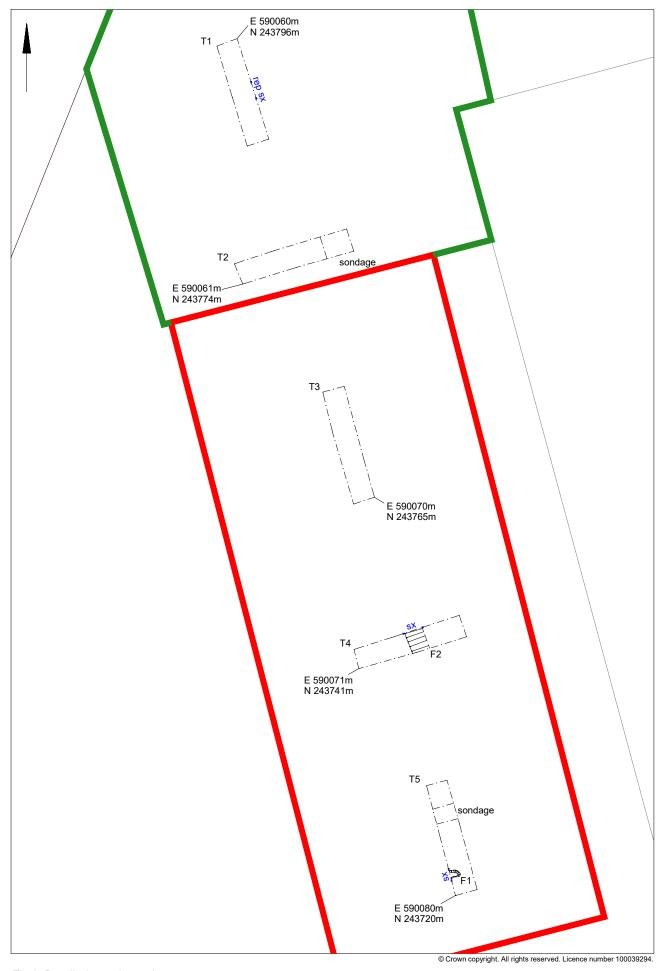
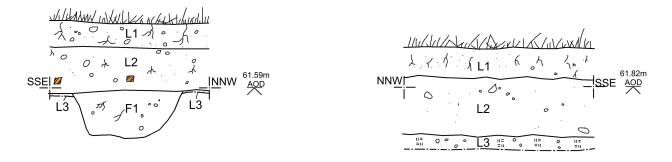


Fig 2 Detailed trench results.





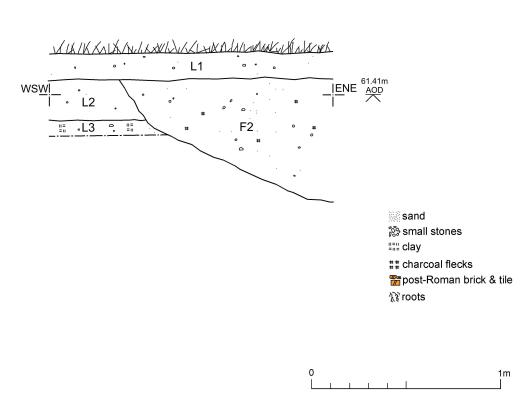


Fig 3 Feature and representative sections.

### Colchester Archaeological Trust



Written Scheme of Investigation for an evaluation by trial-trenching on land to the west of Ten Tree Road, Great Waldingfield, Suffolk, CO10 0SD

September 2024

CAT project ref.: 2024/09d SCC parish code: WFG 070

# Written Scheme of Investigation for an evaluation by trial-trenching on land to the west of Ten Tree Road, Great Waldingfield, Suffolk, CO10 0SD.

#### September 2024

NGR: TL 90070 43750

Planning district.: Babergh Planning ref.: DC/21/00917/FUL

CAT project ref.: 2024/09d

**Curating museum: Suffolk County Council Archaeological Service** 

SCC Parish code: WFG 070

SCCAS monitor: Matthew Baker OASIS id: colchest3-527964

WSI prepared by: Emma Holloway Figure by: Chris Lister

Commissioned by: Heather Gower (Arcady Architects)
Client: Lily Group Holdings

| Prepared by:              | Emma Holloway | Project Officer (Post-excavation & Illustration) |
|---------------------------|---------------|--|
| Reviewed and approved by: | Chris Lister  | Director, Business Operations                    |
| Issued:                   | 13/09/2024    |  |

#### **Colchester Archaeological Trust**

Roman Circus House, Roman Circus Walk, Colchester, Essex CO2 7GZ

tel.: 01206 501785 web: www.catuk.org email: services@catuk.org

#### Site location and description

The site is located on land to the west of Ten Tree Road, Great Waldingfield, Suffolk. The site is centred on National Grid Reference (NGR) TL 90070 43750. The site is a *c* 0.15-hectare plot which lies at c 55m above ordnance datum (AOD) and slopes gently towards the southeast. The site forms part of an agricultural landscape to the north-east of the village of Great Waldingfield within an area formerly in use as a WWII Airfield of the 92nd Combat Wing heavy bomber base (RAF Sudbury).

#### **Proposed work**

The proposed development comprises the construction of a general-purpose collaborative grain store adjacent to an existing grain store.

#### Geology

The British Geological Survey geology viewer (1:50,000 scale¹) shows the site bedrock geology for the site is Crag Group (Sands, gravels, silts and clays. The sands are characteristically dark green from glauconite but weather bright orange with haematite 'iron pans'. The gravels in the lower part of the group are almost entirely composed of flint). Superficial deposits comprise of Lowestoft Formation (an extensive sheet of chalky till, together with outwash sands and gravels, silts and clays. The till is characterised by its chalk and flint content).

#### Archaeological background

The SCCAS brief states that 'with the proposed new building lying directly on the line of a Roman Road (ACT 019). As a result, there is a high potential for the discovery of belowground heritage assets of archaeological importance within the area of the development site.' A formal HER search for the report will be requested as the site is within an area of high archaeological interest or if the SCCSAS feels the site requires one.

#### Planning background

A planning application (DC/21/00917/FUL) was submitted to Babergh District Council in November 2021 requesting "erection of general-purpose collaborative grain store."

In response to consultation with Matt Baker, Suffolk County Council Senior Archaeological Advisor (SCCASA), it was advised that as the site lies within an area highlighted by the Suffolk HER as having a high potential for archaeological deposits, an archaeological condition would be recommended. The recommended archaeological condition is based on the condition based on the guidance given in the National Planning Policy Framework (MHCLG 2023).

#### Requirement for work (Fig 1)

The archaeological work will consist of an evaluation by trial-trenching. Details are given in a Project Brief written by the SCCASA (*Brief for a Trenched Archaeological Evaluation at Grain Store to the West of Ten Tree Road, Great Waldingfield* – SCC 2021).

Specifically, there will be five trenches, three to sample the proposed building and two to sample the car parking area. Each trench will measure 10m long by 1.8m. This equates to 50m of linear trenches covering an area of 90m<sup>2</sup>, which represents a 5% sample of the site.

Localised extensions to trenches may be required by the SCCASA after the site visit.

<sup>&</sup>lt;sup>1</sup> British Geological Survey – <a href="https://geologyviewer.bgs.ac.uk/">https://geologyviewer.bgs.ac.uk/</a>

Trial-trenching is required to:

- identify the date, approximate form and purpose of any archaeological deposit, together with its likely extent, localised depth and quality of preservation.
- evaluate the likely impact of past land uses, and the possible presence of masking colluvial/alluvial deposits.
- establish the potential for the survival of environmental evidence
- provide sufficient information to construct an archaeological conservation strategy, dealing with preservation, the recording of archaeological deposits, working practices, timetables and orders of costs.

#### Specific project aim:

Look for evidence related to the Roman Road noted on the HER as crossing the site. This may add information to the Regional Research Framework question *'LIA-Rom10: Can we map the development of Roman Roads?'* 

(https://researchframeworks.org/eoe/researchframework/v1/question/question-5f626da648c5d)

All work will take place within and contribute to the goals of the Regional Research Frameworks. This includes the regional review by Medlycott (2011) and the recently revised period specific frameworks (accessible via <a href="https://researchframeworks.org/eoe/">https://researchframeworks.org/eoe/</a>).

Decision on the need for any further archaeological investigation (e.g. excavation) will be made by the SCCASA, in a further brief, based on the results presented in the report for this evaluation.

Any further investigation will be the subject of a further WSI, submitted to SCCASA for scrutiny and formally approved by the LPA.

This document represents a Written Scheme of Investigation (WSI) for the archaeological evaluation ONLY; this document alone will NOT result in the discharge of the archaeological condition.

#### General methodology

All work carried out by CAT will be in accordance with:

- Professional standards of the Chartered Institute for Archaeologists, including its Code of Conduct (CIfA 2022 and 2023a-b)
- East of England Standards and Frameworks published by East Anglian Archaeology (Gurney 2003, Medlycott 2011) and the recent review updates on <a href="https://researchframeworks.org/eoe/">https://researchframeworks.org/eoe/</a>
- Relevant Health & Safety guidelines and requirements (CAT 2024)
- the Project Brief issued by SCC Historic Environment Advisor (SCCASA 2021)
- SCC requirements for a trenched archaeological evaluation (SCCAS 2024)
- The project digital management plan (Appendix 1)

CAT is covered by Aviva Insurance Ltd, 006288/04/24, which includes Professional Indemnity £2,000,000, Employer's Liability £10,000,000 and Public Liability £5,000,000.

Professional CAT field archaeologists will undertake all specified archaeological work, for which they will be suitably experienced and qualified.

Notification of the supervisor/project manager's name and the start date for the project will be provided to SCCASA ten days before start of work.

Unless it is the responsibility of other site contractors, CAT will study mains service locations and avoid damage to these.

Prior to the commencement of the site a HER parish code will be sought from the HER team. The HER parish code will be used to identify the finds bags and boxes, and the project archive when it is deposited at the curating museum.

At the start of the project (when the WSI is written) an OASIS online record <a href="http://ads.ahds.ac.uk/project/oasis/">http://ads.ahds.ac.uk/project/oasis/</a> will be initiated and key fields completed (Activity type, Location and Reviewers/Admin areas). At the end of the project all parts of the OASIS online form will be completed for submission to the SHER. This will include an uploaded .PDF version of the entire report.

#### Staffing

The number of field staff for this project is estimated as follows: One CAT Project Officer and one archaeologist for two days.

In charge of day-to-day site work: Nigel Rayner/Sarah Veasey.

#### **Evaluation methodology**

Where appropriate, modern overburden and any topsoil stripping/levelling will be performed using a mechanical excavator equipped with a toothless ditching bucket under the supervision and to the satisfaction of a professional archaeologist. If no archaeologically significant deposits are exposed, machine excavation will continue until natural subsoil is reached. Machine assistance may also be required for very large/deep features and a contingency has been made within the budget if required, but all features will be hand excavated unless specifically agreed with the SCCASA.

Where necessary, areas will be cleaned by hand to ensure the visibility of archaeological deposits.

If archaeological features or deposits are uncovered, time will be allowed for these to be excavated, planned and recorded. **All** features will be excavated and recorded unless otherwise agreed with the SCCASA.

There will be sufficient excavation to give clear evidence for the period, depth and nature of any archaeological deposit. For linear features 1m wide sections will be excavated across their width to a minimum of 10% of the overall length. Discrete features, such as pits, will have 50% of their fills excavated, although certain features may be fully excavated. Complex archaeological structures such as walls, kilns, ovens or burials will be carefully cleaned, planned and fully recorded, but where possible left *in situ*. Only if it can be demonstrated that the complex structure/feature is likely to be destroyed by groundworks, and only then after discussion with the SCCASA, will it be removed.

Trenches will first be stepped where appropriate to allow for safe excavation of deep features. After discussion with the SCCASA the use of a hand-held auger (or a power auger where appropriate) will be used where necessary to gain information from very deep deposits/ features if depth cannot be established through hand excavation.

Any complex/unexpected deposits will be discussed with the SCCASA to agree a strategy.

Fast hand-excavation techniques involving (for instance) picks, forks and mattocks will not be used on complex stratigraphy.

The depth and nature of colluvial or other masking deposits will be established. Therefore, a sondage will be excavated in each trench to test the stratigraphy of the site. This will occur in every trench unless it can be demonstrated that a feature excavated within a particular trench has clearly penetrated natural.

A representative section will be drawn of each trench, to include ground level, the depth of machining within the trench and the depth of any sondages.

A metal detector will be used to scan all trenches and spoil heaps both before and during excavation. This will be carried out by trained CAT staff under the supervision of the

Fieldwork Manager Adam Wightman and Project Officers Ben Holloway, Nigel Rayner, Harvey Furniss and Sarah Veasey who all have more than 5 years experience of metal detecting on archaeological sites. Experienced metal detectorist Geoff Lunn will be available for advice and support throughout the project. Geoff has 5 years experience and has worked with CAT to recover finds from recent excavations at the Mercury Theatre and Essex County Hospital sites in Colchester, and who has also worked with the Colchester Archaeological Group, Suffolk Archaeology, Access Cambridge Archaeology, The Citizan Project (MOLA) and others. If considered necessary, Geoff will be employed by CAT for to assist with the metal detecting. All finds will have their location recorded via GPS or with the Total Station. All spoil heaps will also be scanned and finds recovered. Metal-detectors will not be set to discriminate against iron.

Individual records of excavated contexts, layers, features or deposits will be entered on proforma record sheets. Registers will be compiled of finds, small finds and soil samples.

All features and layers or other significant deposits will be planned, and their profiles or sections recorded. The normal scale will be site plans at 1:20 and sections at 1:10, unless circumstances indicate that other scales would be appropriate.

The photographic record will consist of general site shots, and shots of all archaeological features and deposits. A photographic scale (including north arrow) shall be included in the case of detailed photographs. Standard "record" shots of contexts will be taken on a digital camera. A photographic register will accompany the photographic record. This will detail as a minimum feature number, location, and direction of shot.

Trenches will not be backfilled until they have been signed off by the SCCASA.

#### Site surveying

The evaluation trenches and any features will be surveyed by Total Station or GPS, unless the particulars of the features indicate that manual planning techniques should be employed. Normal scale for archaeological site plans and sections is 1:20 and 1:10 respectively, unless circumstances indicate that other scales would be more appropriate.

The site grid will be tied into the National Grid. Corners of excavation areas will be located by NGR coordinates.

#### **Environmental sampling policy**

CAT aims to follow guidance set out in the Historic England guide for Environmental Archaeology (Historic England 2011). The number and range of samples collected will be adequate to determine the potential of the site, with particular focus on palaeoenvironmental remains including both biological remains (e.g. plants, small vertebrates) and small sized artefacts (e.g. smithing debris), and to provide information for sampling strategies on any future excavation. Samples will be collected for potential micromorphological and other pedological sedimentological analysis. Environmental bulk samples will be a minimum of 40 litres in size, or 100% of the context if less than 40 litres.

Sampling strategies will address questions of:

- The range of preservation types (charred, mineral-replaced, waterlogged), and their quality.
- Concentrations of macro-remains.
- Differences in remains from undated and dated features.
- Variation between different feature types and areas of site.

CAT has an arrangement with Val Fryer / Lisa Gray whereby any potentially rich environmental layers or features will be appropriately sampled as a matter of course. Trained CAT staff will process the samples and the flots will be sent to Val Fryer or Lisa Gray for analysis and reporting.

Should any complex, or otherwise outstanding deposits be encountered, VF or LG will be asked onto site to advise. Waterlogged 'organic' features will always be sampled. In all cases, the advice of VF/LG and/or the Historic England Regional Advisor in Archaeological Science (East of England) on sampling strategies for complex or waterlogged deposits will be followed, including the taking of monolith samples.

#### **Human remains**

CAT follows the policy of leaving human remains *in situ* except in those cases where damage or desecration are to be expected, or in the event that analysis of the remains is shown to be a requirement of satisfactory evaluation of the site.

The SCCAS will be notified immediately if any human remains are encountered during the investigation. The final decision to excavate human remains at this stage rests with SCCAS.

If circumstances indicated it were prudent or necessary to remove remains from the site during the evaluation, the following criteria would be applied; if it is clear from their position, context, depth, or other factors that the remains are ancient, then normal procedure is to apply to the Department of Justice for a licence to remove them. In that case, conditions laid down by the licence will be followed. If it seems that the remains are not ancient, then the coroner, the client, and the SCCASA will be informed, and any advice and/or instruction from the coroner will be followed.

Following Historic England guidance (Historic England 2018) all archaeological human remains excavated during the course of the evaluation will either be analysed and reported by CAT project osteologist Megan Seehra or will be sent to external specialist Julie Curl.

As per SCC guidelines (SCCCAS 2023a) should any furnished burials contain surviving metal grave goods they may require careful excavation and block lifting to preserve any potential mineral preserved organics. MPO's may need on site assessment and removal by a conservator to allow in depth recording of micro-stratigraphy to disseminate the layout of organic components within the burial.

#### Photographic record

The photographic record will consist of general site shots, and shots of all archaeological features and deposits and follow Historic England guidelines (2015a). A photographic scale (including north arrow) shall be included in the case of detailed photographs. Standard "record" shots of contexts will be taken on a digital camera. A photographic register will accompany the photographic record. This will detail as a minimum feature number, location, and direction of shot.

Photographs of significant archaeological features and deposits will be taken using a Nikon D3500 DSLR camera with a 24.2 megapixal DX-format sensor.

#### **Finds**

All significant finds will be retained.

All finds, where appropriate, will be washed and marked with site code and context number.

Most of our finds reports are written internally by CAT staff under the supervision and direction of Adam Wightman (Director of Archaeology), Howard Brooks (Senior Associate) and Laura Pooley (Post-excavation Manager). This includes specialist subjects such as:

ceramic finds (pottery and ceramic building material): Matthew Loughton
 animal bones: Alec Wade (or Adam Wightman/Pip Parmenter - small groups only)
 small finds, metalwork, coins, etc: Laura Pooley
 non-ceramic bulk finds: Laura Pooley
 flint: Adam Wightman or Tabitha Gulliver Lawrence

<u>environmental processing</u>: Bronagh Quinn <u>osteology: (human remains):</u> Megan Beale

or to outside specialists:

animal and human bone: Julie Curl (Sylvanus)

environmental assessment and analysis: Val Fryer / Lisa Gray

archaeometallurgy: David Dungworth

radiocarbon dating: SUERC Radiocarbon Dating Laboratory, Glasgow

conservation/x-ray: Laura Ratcliffe (LR Conservation) / Norfolk Museums Service,

Conservation and Design Services

Other specialists whose opinion can be sought on large or complex groups include:

other: Historic England Regional Adviser in Archaeological Science (East of England).

All finds of potential treasure will be removed to a safe place, and reported immediately to the Suffolk FLO (Finds Liaison Office) who will inform the coroner within 14 days, in accordance with the rules of the Treasure Act 1996. The definition of treasure is given in pages 3-5 of the Code of Practice of the above act. This refers primarily to gold or silver objects.

Requirements for conservation and storage of finds will be agreed with the Suffolk County Council Archaeological Service and carried out as per their guidelines (SCCAS 2023c).

#### Results

Notification will be given to the SCCASA when the fieldwork has been completed.

An appropriate archive will be prepared to minimum acceptable standards outlined in *Management of Research Projects in the Historic Environment* (Historic England 2015).

The draft final report will be submitted within 6 months of the end of fieldwork for approval by the SCCAA.

The approved final report will normally be submitted to the SCCASA as both a PDF and a hard copy.

The report will contain:

- The aims and methods adopted in the course of the archaeological project
- Location plan of the area in relation to the proposed development.
- Section/s drawings showing depth of deposits from present ground level with Ordnance Datum, vertical and horizontal scale.
- Archaeological methodology and detailed results including a suitable conclusion and discussion and results referring to Regional Research Frameworks (EAA8, EAA14, EAA24 and https://researchframeworks.org/eoe/).
- All specialist reports or assessments
- A concise non-technical summary of the project results
- Appendices to include a copy of the completed OASIS summary sheet and the approved WSI

Results will be published, to at least a summary level, in the PSIAH (Proceedings of the Suffolk Institute of Archaeology and History) annual round up should archaeological remains be encountered during the monitoring. An allowance will be made for this in the project costs for the report.

Final reports are also published on the CAT website and on the OASIS website.

#### **Archive deposition**

The archive will be deposited with the Suffolk County Council Archaeological Service as per their archive guidelines (SCCAS 2023b).

If the client does not agree to transfer ownership to SCCAS they will be required to nominate another suitable repository approved by SCCAS or provide funding for additional recording and analysis of the finds archive (such as, but not limited to, additional photography or illustration of objects). In the rare event that artefacts of significant monetary value are discovered, separate ownership arrangements may be negotiated, provided they are not subject to Treasure Act legislation.

If the finds are to remain with the landowner or an approved third party, a full copy of the archive will be housed with the SCCAS.

The archive will be deposited with the SCCAS within 3 months of the completion of the final publication report, with a summary of the contents of the archive supplied to SCCAS. Prior to deposition the project digital management plan (attached) and CAT data management plan (based on the official guidelines from the Digital Curation Centre [DCC 2013]) will ensure the integrity of the digital archive. The digital archive will also be deposited with ADS Archaeology, which will be linked to the Suffolk landing page.

A digital / vector drawing of the site be given to SCCAS for integration into the HER

#### **Monitoring**

The SCCAA will be responsible for monitoring progress and standards throughout the project, and will be kept regularly informed during fieldwork, post-excavation and publication stages.

Notification of the start of work will be given to the SCCASA ten days in advance of its commencement and a monitoring visit will be booked with SCCASA at this time.

Any variations in this WSI will be agreed with the SCCASA prior to them being carried out.

The SCCASA will be notified when the fieldwork is complete.

The involvement of the SCCASA shall be acknowledged in any report or publication generated by this project.

#### Public outreach

As part of CAT's public outreach programme, CAT is committed to engaging our local community with their archaeological resource. Among other activities, CAT regularly invites volunteers to engage in finds processing tasks at our office, such as washing, marking, sorting and packing bulk archaeological finds from commercial archaeological projects. Our volunteer programme is not designed to replace the work of paid archaeologists but to complement it, and to provide greater public benefit by means of community engagement and participation.

CAT volunteers are fully trained in all tasks they are engaged in and are fully supervised by a CAT employee at all times. Finds processing volunteers are managed and supervised by a Junior Project Officer, whose role is to ensure that all volunteer processing is carried out to the highest possible standard and within professional guidelines. This is overseen by the Post-Excavation Manager and Director of Archaeology.

CAT will never use volunteers in place of employees when funding is agreed for the latter, or if doing so would disadvantageously affect the timetable of works agreed between CAT and our clients.

CAT's liability insurance policies cover the activities of volunteers and liability towards them. All activities are carried out according to CAT's 'Volunteer and work experience policy' and 'Outreach, public relations and publicity policy'.

#### Events, activities and social media

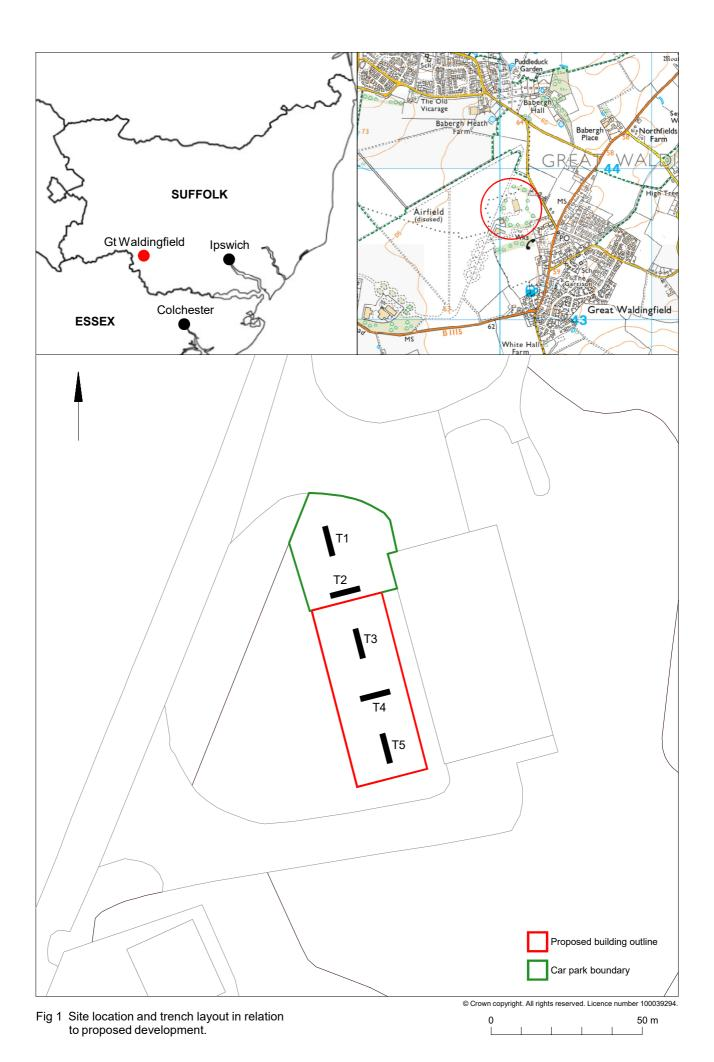
In addition, the CAT website (<a href="www.catuk.org">www.catuk.org</a>) and social media sites are updated regularly with information on our events and activities, with copies of our archaeological reports freely available at <a href="http://cat.essex.ac.uk/">http://cat.essex.ac.uk/</a>. Staff regularly give talks/lectures to groups, societies and schools, information on which (including any fees) is available by contacting the office on 01206 501785. CAT also works in partnership with both the Colchester Archaeological Group and Young Archaeologists Club providing venues for their meetings, advice and assistance.

#### References

Note: all CAT reports, except for DBAs, are available online in PDF format at <a href="http://cat.essex.ac.uk">http://cat.essex.ac.uk</a>

| Brown, D                         | 2011<br>2nd ed | Archaeological Archives: A guide to best practice in creation, compilation, transfer and curation   |
|----------------------------------|----------------|---|
| Brown, N &<br>Glazebrook, J      | 2000           | Research and Archaeology: A Framework for the Eastern Counties 2. Research agenda and strategy. East Anglian Archaeology Occasional Paper 8 (EAA 8)   |
| CAT                              | 2023           | Health & Safety Policy  |
| ClfA                             | 2022           | Code of Conduct.  |
| ClfA                             | 2023a          | Standard for archaeological field evaluation.   |
| ClfA                             | 2023b          | Universal guidance for archaeological field evaluation.   |
| Digital Curation<br>Centre (DCC) | 2013           | Checklist for Data Management Plan v. 4.0   |
| Gurney, D                        | 2003           | Standards for field archaeology in the East of England. East Anglian Archaeology Occasional Papers 14 (EAA 14).                                       |
| Historic England                 | 2011           | A Guide to the Theory and Practice of Methods, from Sampling and Recovery to Post-excavation (second edition). By G Campbell, L Moffett and V Straker |
| Historic England                 | 2015a          | Digital image capture and file storage: Guidelines for best practice. By S Cole & P Backhouse   |
| Historic England                 | 2015b          | Management of Research Projects in the Historic Environment (MoRPHE)  |
| Historic England                 | 2018           | The Role of the Human Osteologist in an Archaeological Fieldwork Project.<br>By S Mays, M Brickley & J Sidell   |
| Medlycott, M                     | 2011           | Research and archaeology revisited: A revised framework for the East of England. East Anglian Archaeology Occasional Papers 24 (EAA 24)               |
| MHCLG                            | 2023           | National Planning Policy Framework. Ministry of Housing, Communities and Local Government.  |
| SCCAS                            | 2021           | Brief for a Trenched Archaeological Evaluation at Grain Store to the West of Ten Tree Road, Great Waldingfield. By M Baker                            |
| SCCAS                            | 2023a          | Excavating inhumations for mineral preserved organics guidance  |
| SCCAS                            | 2023b          | Archaeological Archives in Suffolk: Guidelines for Preparation and Deposition   |
| SCCAS                            | 2024           | Requirements for a Trenched Archaeological Evaluation.  |

Emma Holloway eh@catuk.org





#### **Colchester Archaeological Trust**

#### **Digital Management Plan**

#### **Section 1: Project Administration**

| Project ID / OASIS ID   |
|---|
| CAT Project Code: 2024/09d<br>Suffolk HER Parish Number: WFG 070<br>OASIS ID: colchest3-527964                                  |
| Project Name  |
| Archaeological evaluation by trial-trenching on land to the west of Ten Tree Road, Great Waldingfield, Suffolk, CO10 0SD.       |
| Project Description   |
| Archaeological trial-trenching before the construction of a general purpose collaborative grain store.                          |
| Project Funder / Grant reference  |
| Lily Group Holdings   |
| Project Managers  |
| Adam Wightman (Director of Archaeology), Chris Lister (Director, Business Operations) and Laura Pooley (Postexcavation Manager) |
| Principal Investigator / Researcher   |
| Project Officer (to be determined)  |
| Data Contact Person   |
| Laura Pooley  |
| Date DMP created  |
| 12/09/2024  |
| Date DMP last updated   |
| 12/09/2024  |
| Version   |
| V1  |
| Polated data management policies  |

Related data management policies

Data Management Policy, Colchester Archaeological Trust (in preparation)

ClfA Standard and guidance for the creation, compilation, transfer and deposition of archaeological archives (2014)

ADS Guides to Good Practice (<a href="https://guides.archaeologydataservice.ac.uk/g2gp/Main">https://guides.archaeologydataservice.ac.uk/g2gp/Main</a>)

SCCAS Archaeological Archives in Suffolk: Guidelines for Preparation and Deposition (2023)

#### **Section 2: Data Collection**

#### What data will you collect or create?

The table below provides a summary of the data types, formats and estimated archive volume for data collected/created as part of this project. As the project progresses, more detail regarding files will be added to this DMP.

| Туре             | Format   | Estimated volume (data archive)   |
|------------------|--|---|
| Text / documents | Word/Open Office document<br>(.doc) or (.odt)<br>PDF (.pdf) or (.pdfa) | 20 objects (size <100MB)<br>(Project brief, WSI, report, figures, context data) |
| Spreadsheets     | Excel (.xlsx)  | Specialist data tables (x1)<br>Metadata tables (x4)                             |
| Images           | Lossy graphic file (.jpg)  | Archive shots <150, av size 7KB   |
| Images           | Lossless graphic file (.tiff)  | Report figures (<5)   |
| CAD              | .dxf   | 1 object, 51KB  |

#### How will the data be collected or created?

#### Data standards/methods

Standard methods of data collection will be applied throughout the project. In general, data acquisition standards are defined against ADS Guides to Good Practice.

Methods of collection are specified within the Colchester Archaeological Trust Data Management Policy (in preparation) and will meet the requirement set out in the Project Brief and relevant ClfA Standards and guidance.

Where appropriate, project contributors external to the organisation will be required to include data standards, collection methodology and metadata with individual reports and data.

#### Data storage/file naming

The working project archive will be stored in a project specific folder on the internal server. The internal organisation server is backed up daily to maintain an up to date security copy of the organisation wide data.

Project folders are named following established organisational procedures.

Data collected will be downloaded and raw data will be stored in the appropriate folder.

File naming conventions will follow established organisational procedures based on ADS file naming guidance.

All files included as part of this project archive will include the Site ID (-) and file descriptor (eg Brief).

#### **Quality assurance**

All site records and data collected will be reviewed during project delivery to ensure data is accurate and secure.

Data collection and management are reviewed regularly. This includes a review of internal project folders to ensure our organisational data management standards are being met.

#### Section 3: Documentation and metadata

What documentation and metadata will accompany the data?

The digital data collected will include standard formats which maximise opportunities for use and reuse in the future (see Section 2, above).

A Collection Level Metadata Summary is included in all standard archaeological projects and will be completed as the project is delivered. A working copy will be kept on the organisational server in the Project Folder. The Collection Level Metadata Summary brings together the overarching project details and includes a register of data types and number of objects included in the archive, along with all other archive components.

Metadata tables for each data type will be populated as the project progresses and will use the standard format for each data type as recommended by ADS, who are the intended repository for the digital data archive.

Data documentation will meet the requirement of the Project Brief, Museum Deposition Guidelines and Digital Repository Guidelines.

An archive catalogue documenting both physical and/or digital archive products will be maintained and submitted with both the Museum and/or Trusted Digital Repository.

#### Section 4: Ethics and legal compliance

How will you manage any ethical, copyright and Intellectual Property Rights (IPR) issues?

CAT has a GDPR compliant Privacy Policy which underpins the management of personal data; any personal data is securely stored in password protected files and not retained on the project specific folders.

Personal data will be removed from the archaeological project archive and permission to include individual's names in any reporting is gained prior to use.

Copyright for all data collected by the project team belongs to the organisation, and formal permission to include data from external specialists and contractors is secured on the engagement of the specialist or contractor.

#### Section 5: Data Security: Storage and Backup

How will the data be stored, accessed and backed up during the research?

Digital data will be stored on the organisational server which is backed up daily.

Sufficient data storage space is available via the organisational server and is accessible by staff on and offsite through a secure log-in.

Off-site access to the project files on the organisation's server is provided to support back-up of raw data while fieldwork is ongoing. Where internet access for data back-up is not possible, the raw data will be backed up to a separate media device (such as laptop and portable external hard drive) or downloaded onto the server at the end of each day.

Project files will be copied and shared with external specialists and contractors as necessary, the originals being kept on the organisation server and replaced with any subsequent versions.

#### **Section 6: Selection and Preservation**

Which data should be retained, shared, and/or preserved?

The DMP will be reviewed and updated if necessary, as the project proceeds. Updated documentation will be included in all reporting stages.

Prior to deposition, the DMP will be updated and finalised in agreement with all project stakeholders (including the Local Planning Archaeologist, Client, Museum, ADS).

Selection will be informed by the Colchester Archaeological Trust Data Management Policy, defined against the research aims, regional and national research frameworks, specialist advice and the significance of the project

results.

The project will be published as an online technical report (accessible via CAT Online Report Library (<a href="http://cat.essex.ac.uk/">http://cat.essex.ac.uk/</a>), OASIS and as part of this the archive), with full access to research data.

The project results may provide new research data which can be included in the Historic Environment Record.

The data archive will be ordered, with files named and structured in a logical manner, and accompanied by relevant documentation and metadata, as outlined in Sections 2 and 3 of this DMP.

#### What is the long-term preservation plan for the dataset?

The digital archive will be deposited with the Archaeology Data Service, which is a certified repository with Core Trust Seal.

The archive will be prepared for deposition by the project team and the costs for the time needed for preparation, and the cost of deposition have been included in the project budget.

#### Have you contacted the data repository?

As per the brief, the SCCAS has confirmed that the digital archive component should be deposited with a trusted digital repository, with a copy also being supplied to SCCAS. ADS will be made aware of the need to link the report to the Suffolk landing page.

ADS have not yet been contacted as the intended repository for digital data.

#### Have the costs of archiving been fully considered?

A costing estimate has been produced using the ADS Costing Calculator and sufficient resources to cover these costs, and to allow for the preparation of the archive, have been included in the project budget.

#### **Section 7: Data Sharing**

#### How will you share the data and make it accessible?

A summary of the project has been included on the OASIS Index of Archaeological Investigation and will be updated as the project progresses.

The investigations are likely to result in a number of documents: Brief, WSI, Final Report

The final report is expected to be completed within 6 months of the completion of fieldwork.

As the project progresses reports will be attached to the project OASIS record.

A final version of the project report will be supplied to the Historic Environment Record via OASIS, and any data which they request can also be provided directly.

The location(s) of the final Archaeological Archive will be added to OASIS when appropriate.

The ADS will disseminate the digital elements of the Archaeological Archive online under a creative commons licence and the dataset will receive a unique identifier (DOI).

#### Are any restrictions on data sharing required?

It is not expected that there will be any restrictions on data sharing.

Any data specific requirements, ethical issues or embargoes which are linked to particular data formats will be documented within the relevant metadata tables accompanying the project archive.

#### Section 8: Responsibilities

Who will be responsible for implementing the data management plan?

The Director of Archaeology (Adam Wightman) and Post-excavation Manager (Laura Pooley) are responsible for implementing the DMP, and ensuring it is reviewed and revised as necessary.

Data capture, metadata production and data quality are the responsibility of the Project Team, assured by the Excavation and Post-excavation Managers.

Storage and backup of data in the field is the responsibility of the field team.

Once data is incorporated into the organisations project server, storage and backup is managed by the organisation.

Data archiving is undertaken by the project team under the guidance of the Post-excavation Manager, who is responsible for the transfer of the Archaeological Project Archive to the agreed repository.

### **OASIS Summary for colchest3-527964**

| OASIS ID (UID)                       | colchest3-527964  |  |
|--------------------------------------|---|--|
| Project Name                         | Archaeological evaluation by trial-trenching on land to the west of Ten Tree Road, Great Waldingfield, Suffolk, CO10 0SD: October 2024  |  |
| Sitename                             | Land to the west of Ten Tree Road, Great Waldingfield, Suffolk, CO10 0SD  |  |
| Sitecode                             | WFG 070   |  |
| Project Identifier(s)                | 2024/09d  |  |
| Activity type                        | Evaluation  |  |
| Planning Id                          | DC/21/00917/FUL   |  |
| Reason For Investigation             | Planning: Post determination  |  |
| Organisation<br>Responsible for work | Colchester Archaeological Trust   |  |
| Project Dates                        | 14-Oct-2024 - 14-Oct-2024   |  |
| Location                             | Land to the west of Ten Tree Road, Great Waldingfield, Suffolk, CO10 0SD  |  |
|                                      | NGR : TL 90070 43750  |  |
|                                      | LL: 52.05951740570138, 0.771106356263591  |  |
|                                      | 12 Fig : 590070,243750  |  |
| Administrative Areas                 | Country : England   |  |
|                                      | County/Local Authority : Suffolk  |  |
|                                      | Local Authority District : Babergh  |  |
|                                      | Parish: Great Waldingfield  |  |
| Project Methodology                  | Five trenches were machine-excavated under the supervision of a CAT archaeologist. All work was carried out in accordance with the Brief and WSI.   |  |
| Project Results                      | An archaeological evaluation (five trial-trenches) was carried out on land west of Ten Tree Road, Great Waldingfield, Suffolk in advance of the construction of a new grain store. The footprint of this new grain store lies directly in the proposed line of a Roman road. Despite this, only a tree-throw and modern pit were found during the evaluation. |  |
| Keywords                             |   |  |
| Funder                               | Private or public corporation Lily Group Holdings   |  |
| HER                                  | Suffolk HER - unRev - STANDARD  |  |
| Person Responsible for work          | Adam Wightman, Chris Lister   |  |
| HER Identifiers                      | HER Event No - WFG 070  |  |
| Archives                             | Digital Archive - to be deposited with Archaeology Data Service   |  |
|                                      | Archive;  |  |

Report generated on: 17 Oct 2024, 15:00